

STATUS OF CURRENT AND FUTURE RUSSIAN METEOROLOGICAL SATELLITE SYSTEMS by Roscosmos / Roshydromet

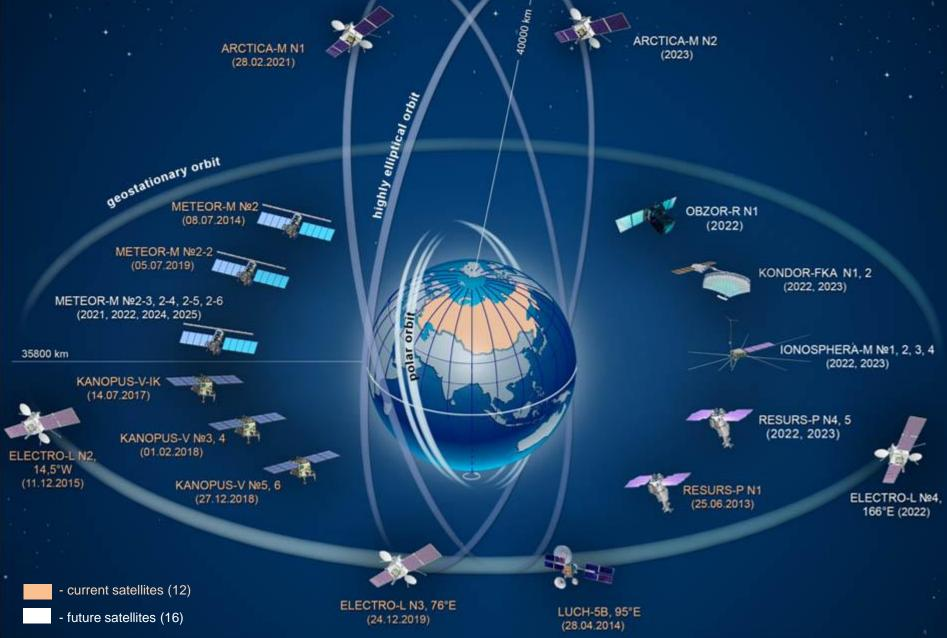
Presented to CGMS-49 plenary session

Coordination Group for Meteorological Satellites

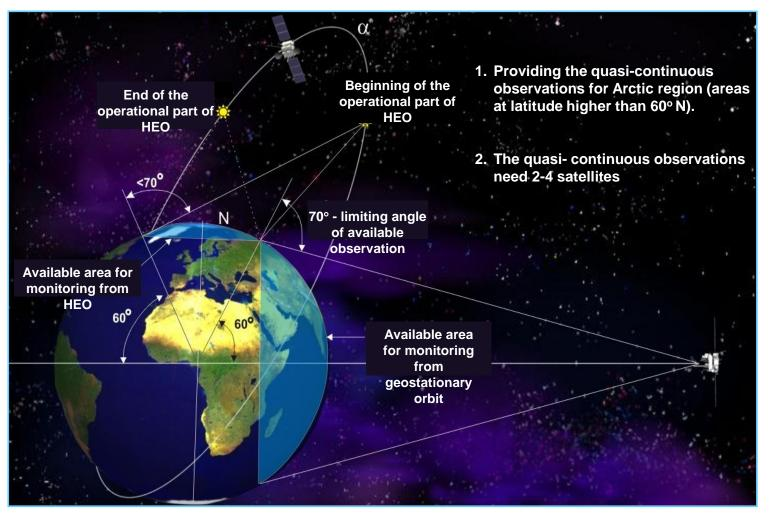


2021

RUSSIAN EARTH OBSERVATION SATELLITE SYSTEM




Highly Elliptical Orbits (HEO) for Arctic Observations



Coordination Group for Meteorological Satellites



Arctica-M N1: Meteorological Satellite in HEO ("Molniya" orbit)

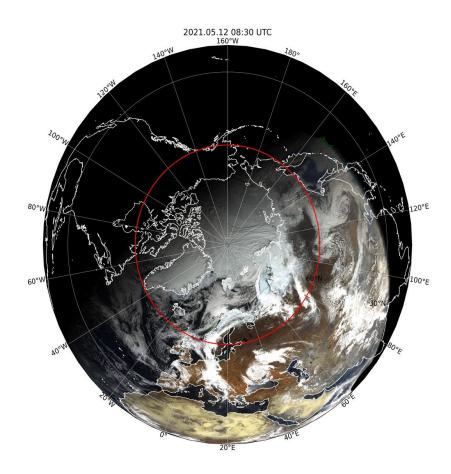


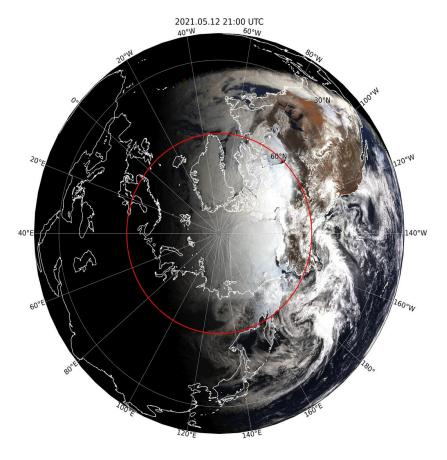
The launch of Arctica-M N1 28 February 2021

Coordination Group for Meteorological Satellites

Parameter	Value	
Orbit:		
Apogee, km	40 000	
Perigee, km	1 000	
Inclination, deg	63,4	
Period, h	12	
1 st apogee longitude, deg	25 W	
2 nd apogee longitude, deg	155 E	
Full number of MSU-GS/A spectral channel	10	
Spectral range, μm from 0,5 to 12		
Resolution (at nadir):		
- VIS-channel, km	1	
- IR-channel, km	4	
Frequency of Arctic region' observation, min:		
- regular mode	30	
- frequent mode	15	

Animations of VIS channels based on Arctica-M N1

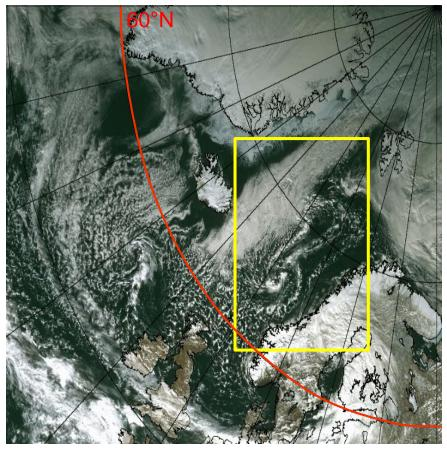


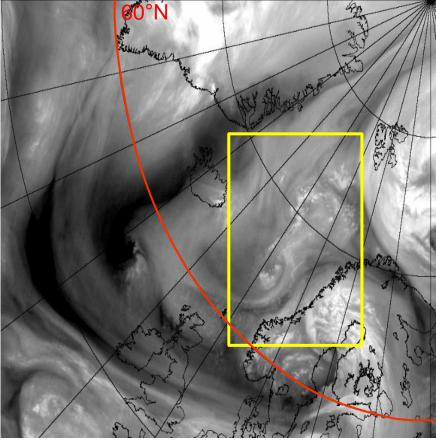


MSU-GS/A 12 May 2021 08:30 – 13:30 UTC Western pass

MSU-GS/A 12-13 May 2021 21:30 – 01:30 UTC Eastern pass

Polar Mesoscale Cyclone Animation based on Arctica-M N1 images



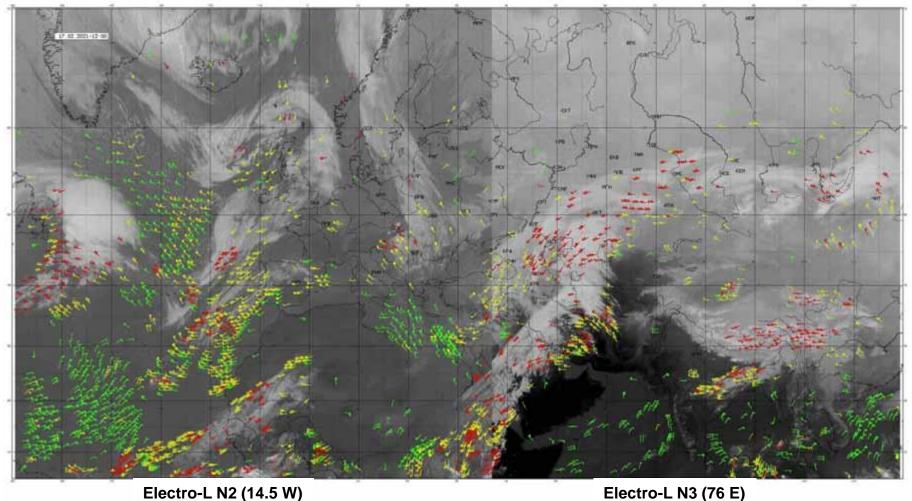


MSU-GS/A RGB images (0,5 - 0,9 μm) 09 April 2021 11:00 - 16:00 UTC

MSU-GS/A Water vapour channel (5,7 - 7,0 μm) 09 April 2021 11:00 - 16:00 UTC

- area of generation and evolution of polar mesoscale cyclones

Global Map of Atmospheric Motion Vectors based on Electro-L N2 & N3



Electro-L N3 (76 E)

color	height	speed value	
u	< 4 km	— z-3 m/s	
<u>11.</u>	4 - 7 km	└─ 5 m/s	
Ш	> 7 km	► 25 m/s Slide: 7	

17 February 2021 12:00 UTC

Thanks for attention!

Coordination Group for Meteorological Satellites

