# Status report on the current and future Indian EO satellite systems



Presented to CGMS-[42] [Plenary] session, agenda item [D.1]





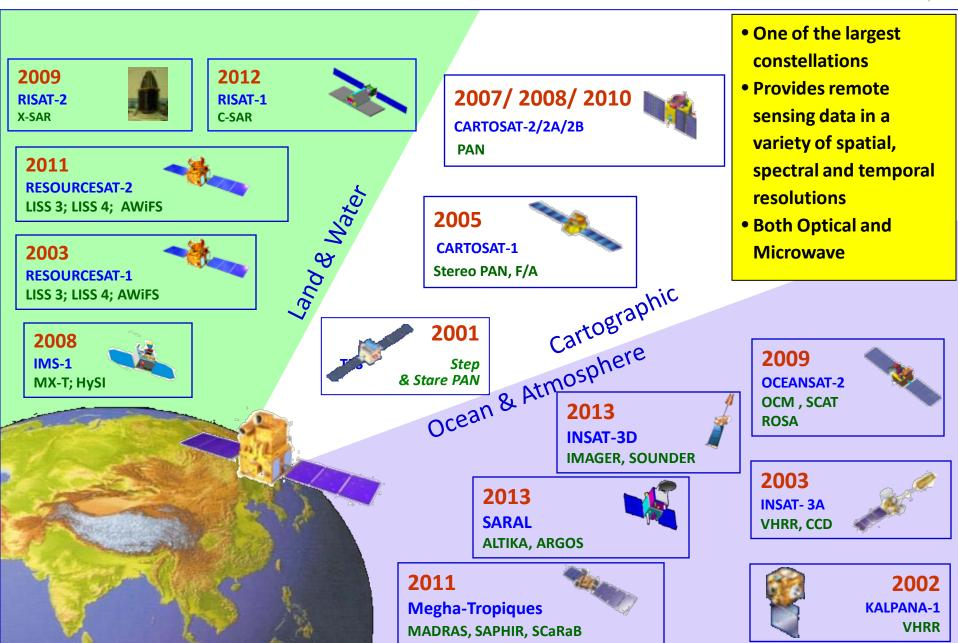






## **Indian Earth Observation Satellites**

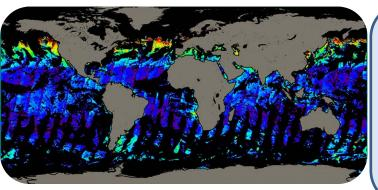




## **Oceansat-2 (2009)**

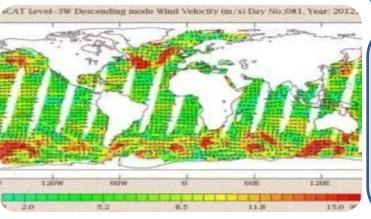


A global mission, providing continuity of ocean color data and wind vector in addition characterization of lower atmosphere and ionosphere from ROSA payload.



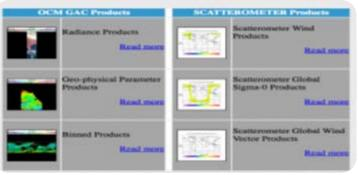
#### Global data acquisition of Ocean colour

- High Resolution Data NRSC and INCOIS
- 1km resolution global products through NRSC Website
- Global Chlorophyll, Aerosol Optical Depth through NRSC Website
- Regional/Global NDVI, VF, Albedo products



#### **Scatterometer Wind Products**

- Reception Station at Svalbard
- Real time transfer and processing
- Uploading to Web within 3 hrs through EUMETCAST
- 1.72 Lakhs data are downloaded from NRSC Website

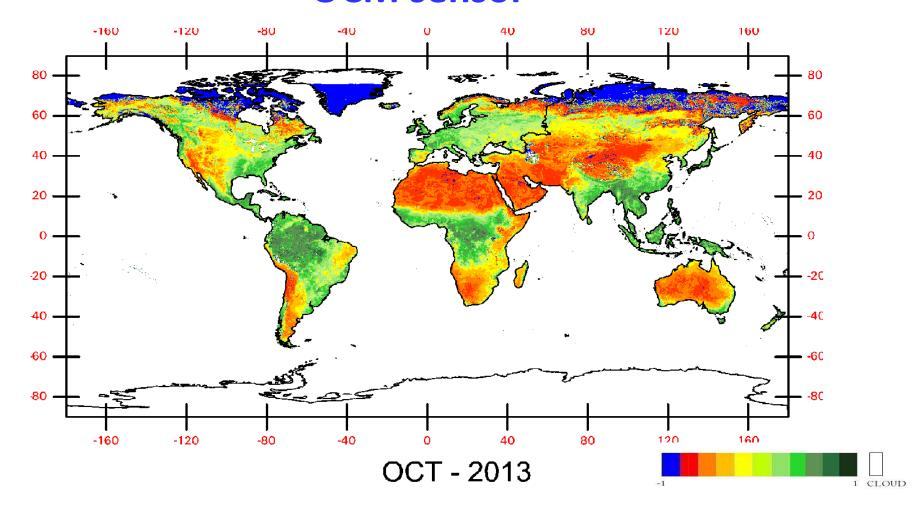


#### **Data Dissemination Mechanism**

- Established Ground station at INCOIS
- Ground station at Bharti, Antarctica is commissioned.
- EUMETCAST, NRSC Website for data and products

# Global Vegetation Index Products from OCM sensor






Pixel Size: 8 km; Cycle: Monthly; Method: Max. Value Composite (to reduce cloud cover) CC>80% with MODIS NDVI

## **OCEANSAT-3 Mission**

**LAUNCH: 2016-17** 





OCEANSAT-3 is a global mission and is configured to cover global oceans and provide continuity of ocean colour data with global wind vector and characterization of lower atmosphere and ionosphere.

#### **Payloads:**

- An 13-band Ocean Colour Monitor (OCM) in VNIR (400-1010 nm range) with 360 m spatial resolution and 1400 km swath for ocean Colour monitoring
- 2-band Long Wave Infra Red (LWIR) around 11 and 12 μm for Sea Surface Temperature (thermal channels) at 1080 m resolution.
- A Ku-Band Pencil beam SCATTEROMETER with a ground resolution of 50 km x 50 km for Continuity of wind vector data for cyclone forecasting and numerical weather modelling

#### **Objectives:**

- Continuity of ocean colour data with improvements to continue and enhance operational services like potential fishery zone and primary productivity.
- To enhance the applications by way of simultaneous Sea Surface Temperature (SST) measurements, in addition to chlorophyll, using additional thermal channels, is envisaged in this mission.
- Continuity of wind vector data through repeat of Scatterometer for cyclone forecasting and numerical weather modelling.
- The mission, in tandem with Oceansat-2 (on availability), will improve the repetivity of ocean colour measurements to every 24 hour and wind vector measurements to every 12 hour.

## Megha-Tropiques (Indo-French Mission: 2011)






For studying water cycle and energy exchanges to better understand the life cycles of the tropical convective system. The satellite is contributing to Global Precipitation Mission (GPM)

#### **SAPHIR**



- Water vapour profile
- Six atmospheric layers upto 12 km height
- 10 km Horizontal Resolution

#### **SCARAB**



- Outgoing fluxes at TOA
- 40 km Horizontal Resolution

#### **MADRAS**

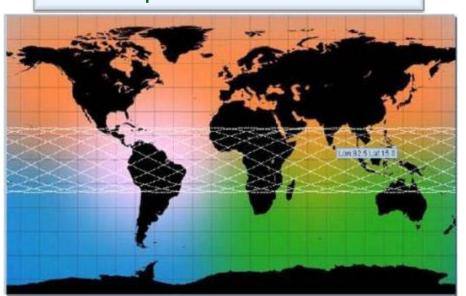


- Precipitation and Cloud properties
- 89 &157 GHz: Ice particles in cloud top
- 18 &37 GHz: Cloud Liquid Water and precipitation; Sea Surface Wind speed
- 24 GHz : Integrated water vapour

#### **Applications:**

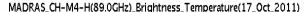
Observations of tropics for

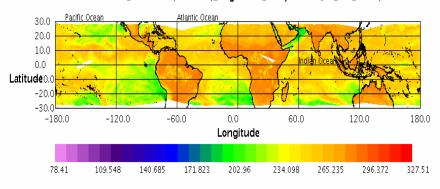
- Water vapour
- Clouds
- Cloud condensed water
- Precipitation
- Evaporation



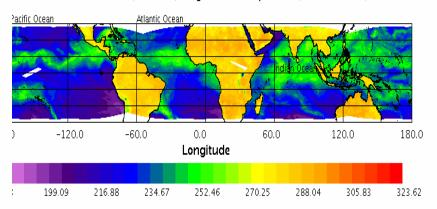
## **MADRAS** Brightness Temperature



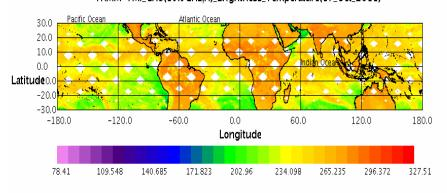




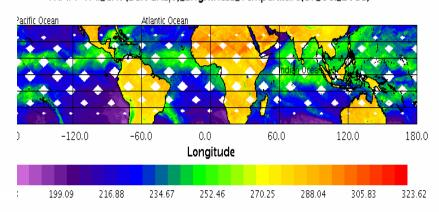
#### MADRAS\_CH-M2-V(23.8GHz)\_Brightness\_Temperature(17\_Oct\_2011)



#### TRMM-TMI\_CH9(85.5 GHz,H)\_Brightness\_Temperature(17\_Oct\_2011)



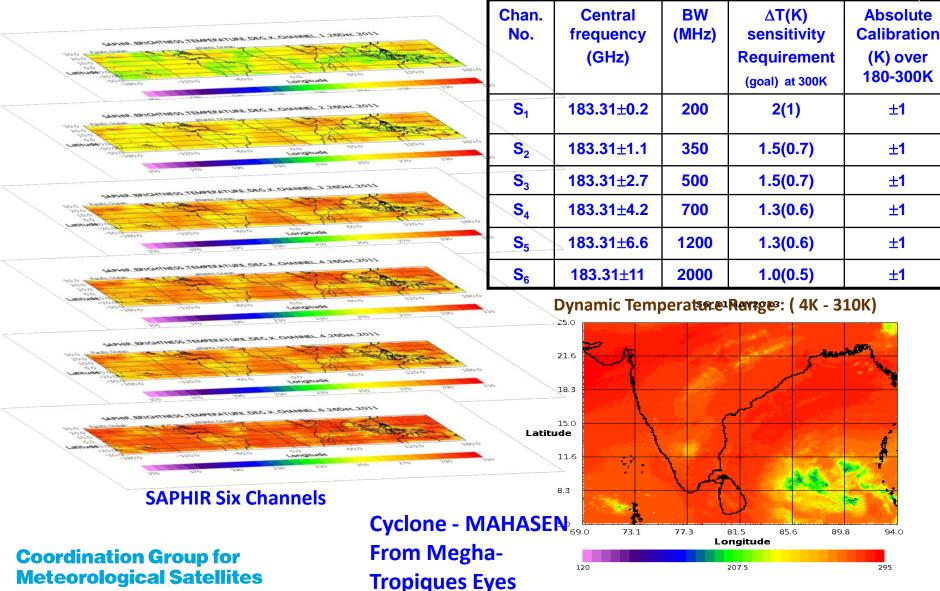
#### TRMM-TMI\_CH5(21.0GHz,V)\_Brightness\_Temperature(17\_Oct\_2011)



## **Coordination Group for Meteorological Satellites**

## **SAPHIR Brightness Temperature Specifications**



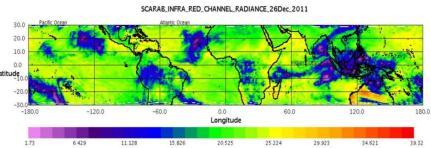


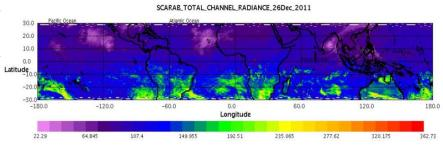




74.9 548AZ	C FRANC SHOLL SHAR	ARTHEL SEC	Married Control of the Control of th	~~	-	<b>LW</b>
NAMES OF TAXABLE PARTY.	Comment of the second	-		D	And described to the second	· ·
2001	-		The Contraction			-
00 /10	1 2	7 3	1 30	-	aus	1800
Camman	The same of the sa	cress	12.53	9,55,55	Coare	
-son	2002 -7200		strutterna/			1974/7578%
		60,1697×	*22.747	73.5575	40° 40°	
	51.36 31.43.					
	AC. CER ARBIL SONAN		W 4511 8511 WAR	3.700E Se	25.5	
249.94933	10. 039 A9WH 37HAK	WHAT STORY	MCAC TO CO.	30	1	
NAME OF STREET	The second	CHARLES THE STATE OF THE STATE		-	The same of the	≥ IR
1005	The state of the s	-	Les from	Commence of the last		The same of the sa
100	1	1	1 30	-	4	7900
Camman	The second second	1/3		9,5555	159.00	2000
2000	2005 -Caps	-45550	southmas			The second second
			The second second	NOV2550	25.250	-15- 1565c
	220 - 500	16,77.60	11431 15 WW			
	10000000					
	MAKE MITOT BUHACH		200 0000	310ec 301	~	
	MAKE JATOT BULLING	WALT SECTION	14 71.88 71.20	7677	_	
North Sec.		CALBORN			and the same of the same of	_
Son Samouna	La Carrie		100	Maria Control	The same	Tota
100/			12 3.27		-	No. of Lot, House, etc., in case of the lot, the
Lamudoo	The state of the s	1 2	1/ 20	1	aass	1865
-51712	CCCV- 2 day	erer-	soungenas	410.50		
-wit	267272		The second secon		1,555,40%	2006255
1	67.7%	202.22	2005 talls 2005 th	~6°455 %A	2017	
	F / 200					1
			00.0011.0011 7	210ec 301.	_	
2.848430	IANO PANOE SOMANOA	WELLSELAND	: 00. PELL BELL TH	21005 301.	-	
CATALOGUE TO SERVICE T	HAND RANGE STRANGE	WALL SEEMS	00.0011.0011.m	Charles and the	And the second second	ر د ا د
SOO SANGER	VOLUME SOLVE CHE	WALL SECVE	The state of the s	Charles and the	And the second second	Sola
300 - 1002	varince were com	MIT SECOM	The state of the s	Charles and the	Marie Comment	The second second
ace ace			1 30	Charles and the	And the second second	The second second
Care Care		HALL SECOND	105		1300	1905
Canalana Saas	The state of the s	age	atumpmas	eas	Marie Comment	The second second
Carried Carried	aur aus		Commune Con		1300	1805
Last Case	aar, aas	ace or	Aungena)	aas seens	1500	1905
Lange of the control	aar, aas	ace or	Aunguras Aunguras accos sasses	0.000 000 000 000 000 000 000 000 000 0	1500	1805
REALES	COLUMN CONTRACTOR COLUMN COLUM	TO NOS	Aunguras Aunguras accos sasses	201754	1500	1805
Construction of the constr	ACHAR SHAKA	TO NOS	Aunguras Aunguras accos sasses	0.000 000 000 000 000 000 000 000 000 0	1500	Jen ave
A STREAM CONTROL OF THE PROPERTY OF THE PROPER	COLUMN CONTRACTOR COLUMN COLUM	TO NOS	00 6517 8517 Mg	2022 2022 1002 2022 2001 E	1500	Visib
Accordance of the control of the con	ACHINE MARIE CHA	75. 325.	Aunguras Aunguras accos sasses	200 AT 100	200 DA	Visib
Son State St	ACAMICE MURIE CHA	TO NOS	Action of the second of the se	2022 2022 1002 2022 2001 E	1500	Visib
Carried Control	ACAMICE MURIE CHA	TO LOCAL	CO SELL SELL THE CO. SELL THE C	200 - 200 -	2000 2000	Visib
SOO TOWNS OF THE SOON OF THE S	ADMINE MARKE CHAN	-0,5353 PF-5050 SSA-881	Action of the second of the se	200 AT 100	200 DA	Visib
Contract and	ACAMICE MURIE CHA	TO LOCAL	According	200 - 200 -	2000 2000	Visib
SOO TOWNS OF THE SOON OF THE S	SON STANDS	-0,5353 PF-5050 SSA-881	According	200 - 200 -	2000 2000	Visib
CONTRACTOR	COSTA COSTA  AND SUBMIC STANCE  AND SUBMIC STANCE  AND SUBMIC STANCE  AND SUBMIC SUBMIC STANCE  AND SUBMIC SUBMIC STANCE  AND SUBMIC SU	-9/3/5 75, 1350 10, 1350 35, 1350 -9/3/5 70, 1405	A Language Comment of the Comment of	2000	2000 2000	Visib
CONTRACTOR	COSTA COSTA  AND SUBMIC STANCE  AND SUBMIC STANCE  AND SUBMIC STANCE  AND SUBMIC SUBMIC STANCE  AND SUBMIC SUBMIC STANCE  AND SUBMIC SU	-9/3/5 75, 1350 10, 1350 35, 1350 -9/3/5 70, 1405	A Language Comment of the Comment of	2000 2000 2000 2000 2000 2000 2000 200	2000 2000	Visible
ALLEAN CONTROL OF THE PROPERTY	COCCY COCC	-465 to	A Language Comment of the Comment of	2000	CO. 200	Visib
AND	COCCY COCC	-465 to	A Language Comment of the Comment of	2000 2000 2000 2000 2000 2000 2000 200	2000 2000	Visib
ASSESSED TO THE PROPERTY OF TH	COCCY COCC	-465 to	A Language Comment of the Comment of	2000 2000 2000 2000 2000 2000 2000 200	CO. 200	Visib
ALEXANDER COOK	COSTA CONTROL STANCE OF COSTA	-6/5/50 -6/5/50 -6/5/50 -6/5/50 -6/5/50 -6/5/50	A Language Comment of the Comment of	2000 2000 2000 2000 2000 2000 2000 200	125.50 12	Visible 1900 St.
Contract and	COCCY COCCS	-6/5-Es 75-1055 -6/5-Es -6/5-Es	Account serving	2000 2000 2000 2000 2000 2000 2000 200	CO. 200	Visible 1900 St.
Comment and	COCCY COCCS	-6/5/50 -6/5/50 -6/5/50 -6/5/50 -6/5/50 -6/5/50	OC BEST, THE SELL THE	1000 ACT 100 A	100.50 100.500	Visib  100.50
ACCEPTANCE CONTROL OF THE PROPERTY OF THE PROP	COCCY COCCS	-6/5-Es 75-1055 -6/5-Es -6/5-Es	Account serving	2000 2000 2000 2000 2000 2000 2000 200	125.50 12	Visible 1985

Channel	Wavelength (mm)	Signal Dynamics W.m <sup>-2</sup> .sr <sup>-1</sup>	Noise (Crest) W.m <sup>-2</sup> .sr <sup>-1</sup>
Sc <sub>1</sub> -Visible	0.55-0.65	120	<1
Sc <sub>2</sub> -Solar	0.2-4.0	425	<0.5
Sc <sub>3</sub> -Total	0.2-200.0	500	<0.5
Sc₄-IR Window	10.5-12.5	30	<0.5





## **Coordination Group for Meteorological Satellites**

## **SARAL: Satellite with Argos and Altimeter**





Altika/SARAL mission belongs to the global altimetry system for the precise and accurate observations of ocean topography, circulation and sea surface monitoring

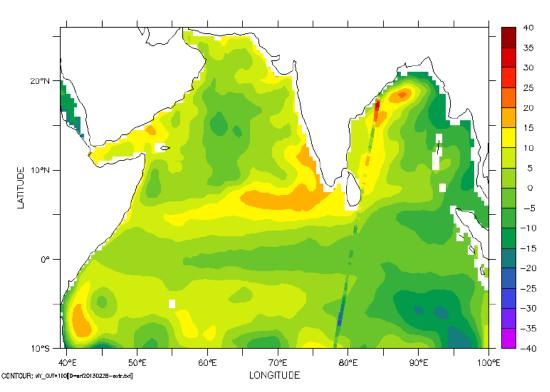
French (CNES)- Indian (ISRO) Collaboration

#### **Mission:**

- Sun-synchronous, polar orbiting satellite
- Inclination: 98.38 Deg.
- Altitude: ~800 km
- Repeat cycle: 35 days

#### **Altika Payload:**

- Ka-band (35.75 GHz, BW 500 MHz) radar altimeter
- Dual-frequency microwave radiometer (23.8 & 37 GHz)
- DORIS
- Laser Retro-reflector Array



SARAL/AltiKA SSHA observation overpass over Indian Ocean on Feb 28, 2013 and SLA from POM model at 0.5 degree resolution.

## **Operational Weather monitoring satellites in GEO**

INSAT-3A VHRR, CCD

Launch:

2003






VHRR Launch:

INSAT 3D Imager

Sounder

Launch:

2013













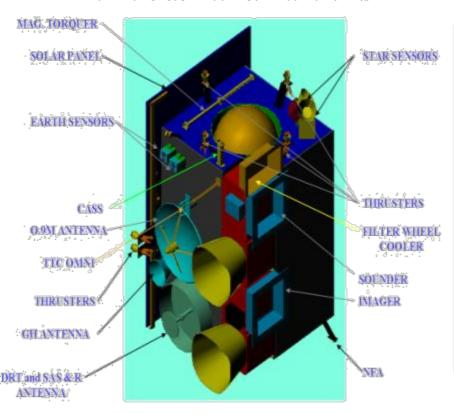


## **INSAT-3D (2013)**



## Follow Mission to Kalpana

## INSAT 3D S/C (STOWED VIEW)



#### **Payloads:**

#### **IMAGER**

- Spectral Bands (6): VIS, SWIR, MWIR, WV, TIR- 1 &2
- Spatial Resolution: 1 km for VIS & SWIR

   4 km for MIR & TIR
   8 km for WV

#### **SOUNDER – Water Vapour & Temperature profiles**

- Spectral Bands (19): SWIR (6), MWIR (5), LWIR (7), Vis (1)
- Resolution (km): 10 X 10 for all bands
- No of simultaneous sounding: 4 per band

Data relay Transponder; Search & Rescue Payloads

## **Potential Applications**

Quantitative precipitation estimation, vertical temperature and moisture profile of the atmosphere, surface and cloud top temperatures, ozone distribution, Sea Surface Temperature (SST), fire, smoke, fog detection, etc.

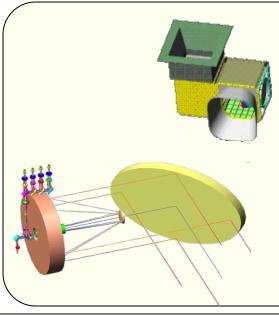
## **INSAT - 3DR**

#### **LAUNCH: 2016**



## Advanced weather satellite of India configured with improved Imaging **System and Atmospheric Sounder**





#### **6 Channel IMAGER**

Spectral Bands (µm)

**Visible** : 0.55 - 0.75 **Short Wave Infra Red** : 1.55 - 1.70 Mid Wave Infra Red - 3.95 : 3.70 : 6.50 **Water Vapour** - 7.10 Thermal Infra Red – 1 : 10.30 - 11.30 Thermal Infra Red – 2 : 11.30 - 12.50

Resolution : 1 km for Vis & SWIR

4 km for MIR & TIR

8 km for WV

#### 19 Channel SOUNDER

Spectral Bands (µm)

**Short Wave Infra Red** 

Mid Wave Infra Red

**Long Wave Infra Red** 

**Visible** 

Resolution (km)

No of simultaneous

Six bands

**Five Bands** 

**Seven Bands** 

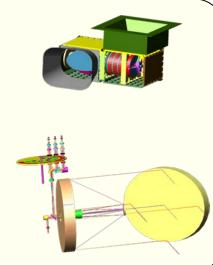
One Band

10 X 10 for all

bands

4 sounding

per band



## **Geo Imaging Satellite (GISAT)**

**LAUNCH: 2016-17** 

इसरो डिन्ट

**LAUNCH: 2016-17** 

- Multiple acquisition capability from a Geosynchronous Orbit
- Geostationary orbit of 36,000 km
- Every 30 minutes observation over India



High resolution multi-spectral VNIR (HRMX-VNIR): 50m Resolution

**Hyper spectral VNIR: 320m Resolution** 

Hyper spectral SWIR (HySI-SWIR): 192m Resolution

High resolution Multi-spectral (HRMX-TIR): 1.5km Resolution

#### **Coordination Group for Meteorological Satellites - CGMS**

## **GISAT-1**

#### Payloads:

1. High resolution multi-spectral VNIR (HRMX-VNIR):

```
Bands: B1 (0.45 mm - 0.52 mm)
B2 (0.52 mm - 0.59 mm)
B3 (0.62 mm - 0.68 mm)
B4 (0.71 mm - 0.74 mm)
B5 (0.77 mm - 0.86 mm)
```

B6 (0.845 mm – 0.875 mm)

50m Res.

2. Hyper spectral VNIR:

No. of Bands : 60 bands in range 0.4 mm to 0.87 mm

Resolution: 320 m

3. Hyper spectral SWIR (HyS-SWIR):

No. of Bands : 150 bands in range 0.9 mm to 2.5 mm

Resolution: 192m

4. High resolution Multi-spectral (HRMX-TIR):

Bands: TIR1 (7.1 mm - 7.6 mm)

TIR2 (8.3 mm - 8.7 mm)

TIR3 (9.4 mm - 9.8 mm)

TIR4 (10.3 mm - 11.3 mm)

TIR5 (11.5 mm - 12.5 mm)

TIR6 (13 mm - 13.5 mm)

1.5 km Res.

- Multi-spectral, multi-resolution imager
- Full or part of the earth disk from Geosynchronou s orbit.

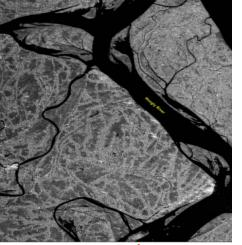
Frequent
Monitoring of
Coastal & Ocean
Parameters



#### **Coordination Group for Meteorological Satellites - CGMS**

**RISAT1(2012)** 






Sunderban (West Bengal) as viewed by RISAT-1



**Modes of Operation** 



Terrain Visualization of RISAT-1

Cloudy Area seen Cloudy Area seen from optical sensor from RISAT-1

- C band SAR 5.35 GHz frequency
- Land, water, Ocean studies & Disaster Applications
- Data is operationally available from NRSC.

**Coordination Group for Meteorological Satellites** 

## **IMAGING MODES**

इसरो डिट्ट

P/L Modes	Swath in Km	Resolution in m
Coarse Resolution ScanSAR (CRS)	220	50
Medium Resolution ScanSAR <b>(MRS)</b>	115	25
Fine Resolution Stripmap Mode (FRS-1)	25	3
Fine Resolution Stripmap Mode (FRS-2)	25	9
High Resolution ScanSAR Mode (HRS)	10 x 100	1

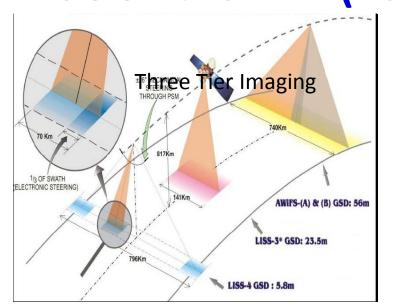
#### **MISSION**

·	111331011
Particular	Value
Orbit	Circular Polar Sun
	Synchronous
Orbit Altitude	536 km
Orbit Inclination	97.552 degrees
Orbit Period	95.49 min
Number of Orbits per day	14
Repeativity	25 days
Local Time of Equator	6:00 am/6:00 pm
Crossing	

Agency, version?, Date 2014? [update filed in the slide master]

#### **Coordination Group for Meteorological Satellites - CGMS**

## RESOURCESAT-2 (2011) Payload Specifications Final Spatial 5.8m (USS-4MX) 23.5m (USS-











Spatial	5.8m (LISS-4MX) , 23.5m (LISS-
Resolution	3), 56 m (AWIFS)
Swath	70Km (LISS-4MX) , 141 Km (LISS-
	3), 740 Km (AWIFS)
Spectral Band	0.5-0.85 microns
Quantization	10 / 12 bits
ROLL tilt	+/- 26 deg (only for LISS -4MX)
<b>OBSSR Capacity</b>	300 GB

## **MISSION**

Semi-major axis	7195.12 Km
Altitude	817 Km
Inclination	98.69 deg
No of orbits per day	14 5/24
Orbit period	101.35 min
Eccentricity	0.0001
Receptivity (LISS-III)	24 days
Revisit (LISS-IV)	5 days
Receptivity (AWIFS)	5 days
<b>Ground Track</b>	6.65 Km/sec
Velocity	
<b>Equatorial Crossing</b>	10:30 AM (descending)

## **RESOURCESAT-2A**

**LAUNCH: 2015-16** 





#### **Major Objectives**

- To provide continuity of on-going services of Resourecesat-2 and ensure in-orbit redundancy of the satellite
- Increased frequency of observations in tandem with Resourcesat-2 during overlap period
- To explore newer application areas in Land and Water Resources monitoring & management


SENSORS	SPECTRAL BANDS	Ground Resolution (meters)	Swath (km)	Radiometric Resolution (bits)	Revisit Cycle (days)
LISS III VNIR/SWIR	B2 B3 B4 B5	23.5	141	10	24
LISS-IV MX VNIR	B2 B3 B4	5.8	70	10	24
AWiFS VNIR/SWIR	B2 B3 B4 B5	56	740	12	5

## **Cartosat-1 and 2 (2005, 2007)**



#### **Cartosat-1**

- 2.5 m resolution, 30 km Swath
- Stereo mission; +26° / -5° forward/
   Aft view
- Revisit : 5 days
- Along Track Stereo viewing first of its kind in the world





#### **Cartosat-2**


• Swath (km) : 10

• SNR : ≥ 180

• IGFOV (m) : 0.8

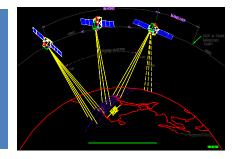
• SWR (%) : ≥ 10

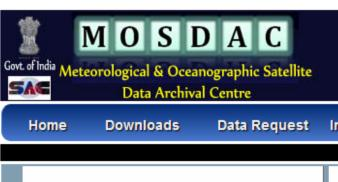




## Cartosat-2 Data Products - Handling of unique imaging modes

- o **paint brush**
- multi-view in step and stare
- spot scenes









OCEANSAT2







INSAT-3D I

In-Situ Stations Services Validation Documents Feedback

#### MOSDAC OBJECTIVES

Application of Space Technology for the benefit of the common man.

Weather forecasting. cyclone prediction & continuous weather & ocean data availability.

#### FTP SITES

MOSDAC | MEGHATROPIQUES | CALVAL | PRWONAM | SARAL

ALERTS FROM EXPERIMENTAL FORECAST Utton: Whand Heavy Rain/Cloudburs

#### **EVENTS**

#### Archives

EVENTS OF NOVEMBER 2013 MARS COLOR CAMERA CAPTURES CYCLONE HELEN on NOV. 19, 2013

#### MISSIONS

KALPANA **INSAT3A** 

OCEAN SAT2

MEGHATROPIQUES(MT)

SARAL INSAT-3D

#### SERVICES

PRODUCT CATALOGUE METADATA

SATELLITE DATA

IN-SITU DATA

WEATHER FORECAST

SEA STATE FORECAST

CYCLONE No Cyclone in Ind CALVAL

AWS-MP

#### TODAY'S FORECAST OF AHMEDABAD

Rain (mm): No Rain

Temperature(°C):42.9(14:30 Hrs)

Humidity(%):65.5(17:30 Hrs) more

#### ANNOUNCEMENTS




APR 9, 2014: With deep regret, SAC announces the discontinuation of VALUE ADDED OSCAT WIND PRODUCTS on MOSDAC web site from Feb 21, 2014 onwards, due to payload problem.

#### APPLICATIONS

SARAL - World Sea State Atlas MEGHA-TROPIQUES & SARAL Satellites

- Current Position
- Orbit Viewer


#### KALPANA-1




#### INSAT-3D



MEGHA TROPIQUES



#### SARAL-SSHA



#### **HEAVY RAIN**



Site Map

CopyRight Policy | Privacy Policy | Hyperlink Policy | Terms and Conditions | Data Access Policy | Glossary

Disclaimer

\*Best Viewed in 1024x768. Copyright © 2012 MOSDAC.Developed by DWD, SAC.Last Updated: 29-04-2014 01-05-2014 18:34:57

Visitor No #386924



Data Archival Centre

2002 KALPANA INSATS

2009 00FANATZ 2013

Login | SignUp | About Us | Contact | FAQ --Search--

Z013 INSAT3D



Go

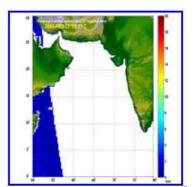




Satellite based Cyclone Observations and Real-time Prediction over the Indian Ocean

Current Date : Thu 01 - May - 2014 Time : 07 : 09 IST





No Cyclone in Indian Ocean



Kalpana IR Image



Longitude 94.02 Latitude 8.33



This is an experimental run. Cyclone position, Intensity and Forecast shown may be subject to large errors. Information must be used with caution.















Cyclogenesis

#### **Coordination Group for Meteorological Satellites - CGMS** NASA-हसरी **। इ**न्व NOAA **NEPAL ECMWF SPECTRUM OF USERS NETHER CNES LANDS** Inter **National Users** US-**JAPAN** UNIV **BARC** NCMRWF KSNDMC MP **INCOIS FOREST GERMA** DEPT. **FRANCE** N UNIV. INDIAN **KIRUNA** EDU. **AIR SWEDE** INST. **FORCE** N **INDIAN CDAC NAVY National** IITM **IMD Coordination Group for Users CGMS Meteorological Satellites** Agency, version?, Date 2014? [update filed in the slide master]



## Bhuvan: ISRO's Geo-portal



**Bhuvan** is a Geo-portal of ISRO (<a href="http://bhuvan.nrsc.gov.in">http://bhuvan.nrsc.gov.in</a>), allowing host of services covering visualization, free data download, thematic map display and analysis, timely information on disaster and project specific GIS applications since August 2009.

Name	Description	Data Availability
Bhuvan 2D / 3D	Allows visualization with pan, zoom, place	Resourcesat-1- AWiFS, LISS III & LISS IV, Cartosat
	name search, overlays and online editing	1 & 2 – PAN (merged with LISS IV), Oceansat –
		1&2 - OCM
NRSC Open EO	Allows download of free satellite data and	Resourcesat-1: AWiFS Ortho and LISS III Ortho,
Data Archive	products of specified period and resolution	IMS-1: HySI, CartoDEM, Oceansat-2:OCM2:
(NEODA)		NDVI(LAC, GAC), VF and Albedo, Tropical Cyclone
		Heat Potential, Ocean Heat Content, D 26, Wind
		Products.
Thematic Services	To display or analyze using WMS / WMTS	Thematic Maps of 1:10,000, 1:50,000, 1:250,000 –
	(OGC web Services)	Landuse/Landcover, Wasteland, Geomorphology,
		Lineament, Urban Landuse, Urban Sprawl,
		Erosion, Salt Affected and Water Logged Area,
		Water bodies.
<b>Disaster Services</b>	To provide <u>timely information</u> on various	Drought, Earthquake, Flood, Forest Fire, Landslide
	disasters for better decision making	and Cyclone.
		Data Support for International Disasters.
Projects	To provide <u>platform</u> to create, visualize,	Municipal GIS, Tourism GIS, Forestry, Irrigation,
	share, analyze Geospatial data products	Agriculture, Urban etc
	and services towards Spatial Mashups	
	•	



## **NOEDA Products in Bhuvan Store**

#### A. Satellite/Sensor Basic Data

No.	Product	Resolution	Availability	Coverage: Tile Extent/Spatial Extent	Tiles/ Files
1	IMS-1:Hyper spectral Imager	Spectrally deconvolved 17 bands	2008-12	India: Scene Based	306
2	RS-1: AWiFS Ortho	56 m	2008, 2009 (2 seasons), 2010 (2 seasons)	India: 1° X 1°	1648
3	RS-1:LISS III Ortho	24 m	2008-09, 2011	India: 15' X 15'	9636
4	Cartosat-1: DEM	30 m	2006-08	India: 1° X 1°	375

## **B.** Thematic Products – Land Geophysical

No.	Product	Resolution	Availability	Coverage: Tile Extent/Spatial Extent	Tiles/ Files
1	OS-2:OCM: NDVI	1 Km	2011(Monthly), 2012 and 2013 (Fortnight)	India	44
2	OS-2:OCM: Vegetation Fraction	1 Km	2011(Monthly), 2012 and 2013 (Fortnight)	India	44
3	OS-2:OCM: NDVI - Global Coverage	8 Km	2013	Global Coverage	5
4	OS-2:OCM: Albedo	1 Km	2013 (Fortnight)	India	7



## **NOEDA Climate Products in Bhuvan Store**

## C. Ocean – geophysical

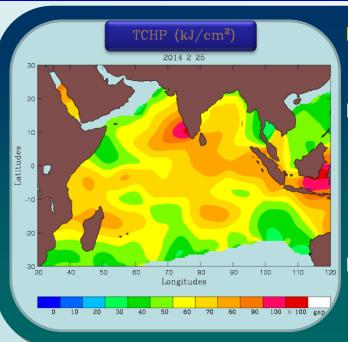
No.	Product	Resolution	Availability	Coverage: Tile Extent/Spatial Extent	Tiles/ Files
1	Tropical Cyclone Heat Potential	0.25°	Jan 1998 – till date	North Indian Ocean (30S – 30N; 30-120E)	~6000
2	Ocean Heat Content	0.25°	Jan 2002 – till date	North Indian Ocean (30S – 30N; 30-120E)	~4400
3	Depth of 26°C Isotherm	0.5° x 0.5°	July 2013 – till date	30° S - 30° N; 30° E - 120° E	~200

#### D. Ocean – wind

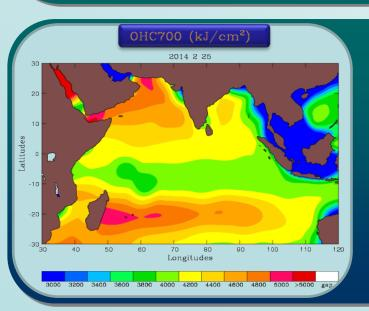
No.	Product	Resolution	Availability	Coverage: Tile Extent/Spatial Extent	Tiles/ Files
1	Ocean Wind Stress	0.5° x 0.5°	Jan. 2012 – Mar'14	30° S- 30° N; 30° E- 120° E	~800
2	Ocean Wind Stress Curl	0.5° x 0.5°	Jan. 2012 – Mar'14	30° S- 30° N; 30° E- 120° E	~800
3	Ocean Wind Velocity	0.5° x 0.5°	Jan. 2012 – Mar'14	30° S - 30° N; 30° E- 120° E	~800



## **Oceanic Heat Content Products**



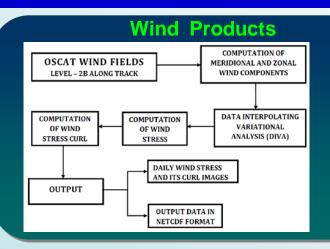
- ☐ Tropical cyclone heat potential (TCHP) a measure of energy available for cyclones by summing the heat content in ocean water where SST is above 26 deg.
- □ It is predicted with input parameters (a) sea surface height anomaly (SSHA) from Aviso altimeters, b) sea surface temperature (SST) from TRMM Microwave Imager (TMI) & (c) the climatological values of the depth of the 26°C isotherm (D26) derived from temperature profiles of World Ocean Atlas 2009.
- Daily 0.25 degree TCHP and 0.5 deg. D26 available since January 1998 to present (one week delay) in png format



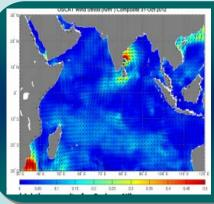
- Ocean Heat Content at 700m Layer (OHC<sub>700</sub>) important climatic parameter required for atmospheric and oceanic studies like cyclone and monsoon prediction and ocean heat transport estimations.
- ☐ It is predicted (a) SSHA from altimeters, b) SST from TRMM-TMI, and (c) the climatological values of OHC<sub>700</sub> derived from temperature profiles of World Ocean Atlas 2009.
- The prediction model is similar one of ANN
- □ Daily 0.25 degree OHC<sub>700</sub> available since January 2002 to present (one week delay) in png image format

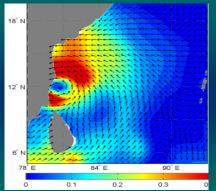


## **Oceanic Wind Products**



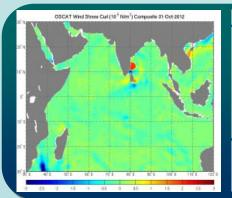
- Daily and Two days wind composites generated from OSCAT over Indian Ocean using Data Interpolation Variational Analysis (DIVA) Methodology developed in collaboration with INCOIS and RC-E.
- Validated with in-situ buoys (r=0.81) and ASCAT Winds
- Wind velocity, stress and curl products are provided in a
   0.5 deg x 0.5 deg grid and made available in 'png' and netcdf formats. Reprocessing of these products @25km in progress






#### **Wind stress**

- Horizontal force of the wind or wind stress is calculated from OSCAT wind speed and nonlinear drag coefficient.
- Zonal (E-W) /Meridional (N-S) stress products are estimated with angular components of wind vector and combined to release the total wind stress



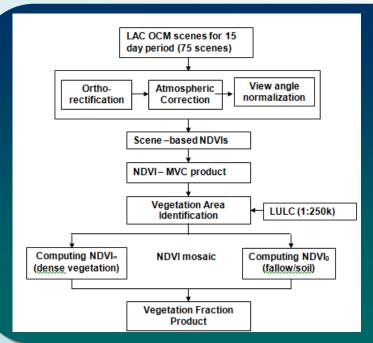


#### **Stress Curl:**

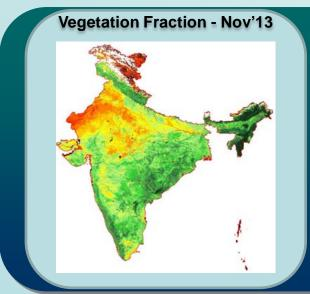
 Curl - a measure of rotation of ocean surface circulation and computed from the zonal and meridional components with numerical differentiation method.

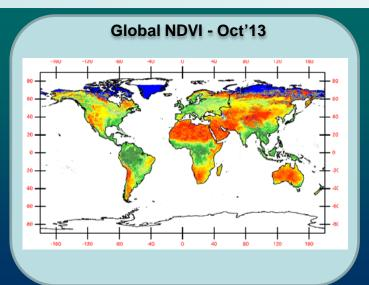


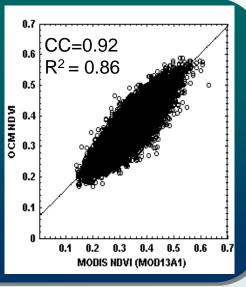
## **Terrestrial Vegetation Products**



- OCM LAC Vegetation products: Advantages of Wide swath of 1420 km, High revisit cycle of 2 days and high radiometric resolution (12 bits per pixel) prompted to attempt land geophysical products from OCM sensor.
- □ Salient features: orthorectification, atmospheric and view angle correction, maximum value compositing (MVC) to minimize cloud masking the land cover
- ☐ 15-day or Fortnightly composite of NDVI and vegetation fraction products are generated and validated with MODIS vegetation products.
- ☐ The products are released at 1 km resolution in tiff from 2011 onwards.
- □ OCM GAC NDVI products are monthly (4-cycle MVC) at 8 km resolution









## **ISRO Cal Val Activities - Overview**

 Establishing an Indian Cal-Val Program - by setting up instrumented CAL sites for themeoriented ISRO missions.

 Collaborating with WGCV teams for Inter-Sensor Calibration with contemporary sensors over CEOS specified global calibration sites.







#### **Joint Calibration Exercise:**

# इसरो ंडार

## **RS2 AWIFS & MODIS Cross Calibration over Libya-4 CEOS Site**

Collaboration with MODIS (NASA) - FP: Jack Xiong

- Cross calibration was based on 14 AWIFS acquired during June
   2011 Dec. 2012 and corresponding day data of MODIS
- BRDF, Spectral Mismatch, Water Vapor effects are compensated to obtain Radiometric Bias\* between two sensors

TEDDA

*Bias =	$ ho_{ extit{MODIS}}^{ extit{TOA}}$
	$\overline{ ho_{\scriptscriptstyle AWIFS}^{\scriptscriptstyle TOA}}$

Bands	TERRA -	Bias	CE-95 Limits	Std. Dev.
				(%)
AWIFS B2	MODIS B4	1.014	0.967 – 1.06	8.552
AWIFS B3	MODIS B1	1.027	0.994 – 1.06	6.095
AWIFS B4	MODIS B2	1.045	1.020 – 1.069	4.513
AWIFS B5	MODIS B6	1.096	1.061 – 1.130	6.302
Bands	AQUA -	Bias	CE-95 Limits	Std. Dev.
				(%)
AWIFS B2	MODIS B4	1.012	0.962 - 1.061	9.076
AWIFS B3	MODIS B1	1.024	0.992 – 1.056	5.871
AWIFS B4	MODIS B2	1.045	1.016 – 1.074	5.347
AWIFS B5	MODIS B6	-	-	_

#### **Results:**

- 1) Biases for AWIFS B2, B3 within 2% while ~4.5% for B4
- 2) Bias is about 9.6% for AWIFS B5
- 3) Std. Dev. is higher; further acquisitions /long term analysis in progress.

#### Joint Calibration Exercise:

## LISS4 Calibration Exercise over CEOS Geometric Sites (Sioux Falls, Pueblo)

**Collaboration with USGS – FP: Greg Stensaas** 

- Statistics generated were from 560 and 670 control points.
- Control points from a high resolution, high accuracy (<60cm) aerial imagery.</li>

#### **Band Misregistration Error (Specs: ± 0.3 p RMSE)**

Parameter	Red (B3) - Green (B2)	
	Line (AL)	Pixel (AX)
Min	-0.24	-0.32
Mean	0.00	0.00
Max	0.25	0.32
RMSE	0.12	0.16

Parameter	Near IR (B4) - Red (B3)	
	Line (AL)	Pixel (AX)
Min	-0.34	-0.28
Mean	-0.02	-0.03
Max	0.30	0.22
RMSE	0.17	0.13

#### **Location Inaccuracy Specs: < 200m RMSE**

Parameter	Location Error pixels (in m)	
	Line (AL)	Pixel (AX)
Min	0.75	4.3
Mean	28	19.7
Max	55.4	35.1
Std.Dev.	14	7.9
RMSE	31.3	21.2

#### **In Progress:**

- Radiometric Calibration with L7/L8 over CEOS sites
- Geometric calibration to be repeated for consistency

# RISAT-1 Calibration Exercise at Gunning (Canberra, Australia)



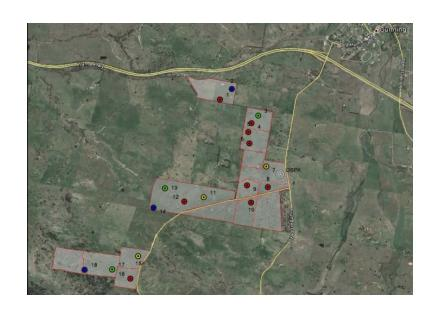
Collaboration with Geoscience, Australia – FP: Medhavy

Joint Calibration Exercise - with Passive Corner Reflectors Image Acquisition planned between Dec13 and Mar14

18 Triangular Trihedrals installed at Location ~ (149.20 Lat/-34.8 Long)

**CR Array Lay-out Map** 

CR Type	CR No.	CR Size (m)
Mesh	1,6,10	1.5
Powder	4,9,12	1.5
	(7,11,15)	1.0
Metal	(5,8,16)	1.5
	(3,13,17)	2.0
	(2,14,18)	2.5



Installation completed by 20DEC13
RISAT-1 Imaging and Processing in progress



## **INDIAN** EO **MISSION TIMELINE**







2018





**SCATSAT-1** 



FUTURE MISSIONS



**SARAL(2012)** 



INSAT-3D (2013) CURRENT MISSIONS



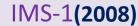
Resourcesat-2(2011)













Carto-2 (2007)





Catro-1(2005)

IRS-P6 (2003)



INSAT-3A (2003)

2002

**Coordination Group for Meteorological Satellites** 

**EARTH OBSERVATION MISSIONS**