

Progress Report on the RA II
WIGOS Project

to Develop Support for NMHSs in Satellite Data, Products and Training

Co-coordinator, JMA and KMA

Presented to CGMS-42 plenary session, agenda item [F.1]

I-1 History of RA II WIGOS Project


"Pilot Project to Develop Support for NMHSs in Satellite Data, Products and Training"

✓ Adopted in the 14th session of WMO Regional Association II (XIV-RA II), held in Tashkent, Uzbekistan in December 2008



Procession to a WMO RA-II WIGOS Project

✓ Agreed in the 2nd Coordination Group Meeting at Jeju, Republic of Korea on 8 October 2012



"RA II WIGOS Project to Develop Support for NMHSs in Satellite Data, Products and Training from 2013"

✓ Decided at the 15th session of WMO RA II (RA II-15) at Doha, Qatar on 13-19 December 2012

I-2 Coordinating Group Members



II. First to Fourth-Phase Accomplishment

```
1st: Sep. 2009 – Aug. 2010
2nd: Sep. 2010 – Aug. 2011
3rd: Sep. 2011 – Aug. 2012
4th: Sep. 2012 – Aug. 2013
```

- 1. Quarterly newsletters for RA II Members
- 2. Establishment of RA II Pilot Project Webpage on the WMO Space Programme (WMOSP) website (hosted by WMOSP)
- 3. Establishment of Portal Site for accessing satellite imagery, data and products as well as training on the Webpage
- 4. Conducting RA II Pilot Project questionnaire on the web to understand the needs of satellite data users in RA II
- 5. Operating on-site "Training Program" of satellite data processing, utilization and application as part of VLab

II-1 Quarterly Newsletters

Contents

- Information on access to satellite imagery, data and products, including application products
- News on meteorological satellites and new services
- Progress in the Pilot Project
- Introduction to the activities of other RAs and WMO VLab activities
- Information on training activities and satellite related meetings

Issued Date

News letters have been issued almost quarterly.

Newsletter Vol. 1 No. 1, Sep. 2009 Newsletter Vol. 1 No. 2, Apr. 2010

.

Newsletter Vol. 3 No. 3, Jul. 2012 Newsletter Vol. 3 No. 4, Sep. 2012



II-2 Coordinating Group Meeting

The 1st Meeting in Tokyo, Japan, 21–23 February 2011

- Agreed to clarify satellite users' needs and determine the status of utilization through the RA II Pilot Project questionnaire system;
- Agreed to share information on access to satellite imagery, data, products and training information through the RA II Pilot Project portal site; and
- Shared an understanding that cultivating human resources is essential in promoting the utilization of satellite products.

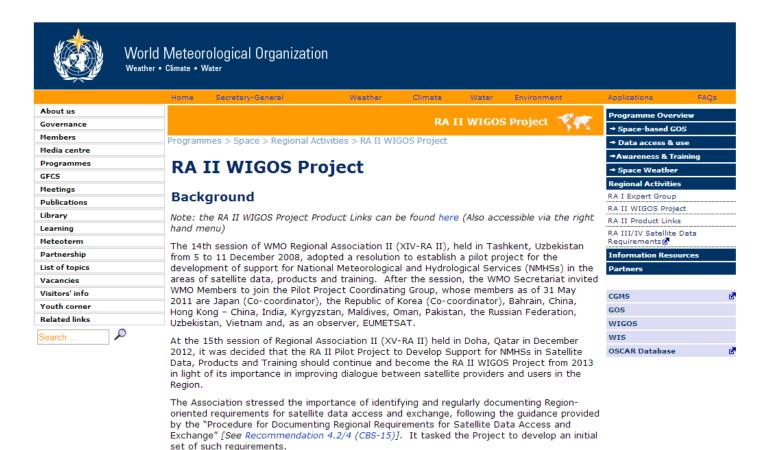
The 2nd Meeting in Jeju, Korea, 8 October 2012

- 4th phase action plan agreed to continue and extend on-going activities
- Agreed to proceed to a WMO RA-II WIGOS project

III. Progress and Plan of the RA II WIGOS Project

RA II WIGOS Project webpage

http://www.wmo.int/pages/prog/sat/ra2wigosproject-intro_en.php



Mission

This project assists NMHSs in RA II to make better use of satellite-related information. The major focus of the initiative is to facilitate the timely provision of satellite-related information by satellite operators themselves to users, i.e., NMHSs in RA II, especially developing countries including LDCs. It is necessary to create synergy between other ongoing projects such as the WMO-CGMS Virtual Laboratory (VLab) and provide greater benefits while avoiding duplication of effort.

III-1 Accomplishments (Jan. 2013 ~ April 2014)

Quarterly Newsletters to RA II Members

- Issued Date
 - Vol. 4/No. 1, April 2013
 - Vol. 4/No. 2, June 2013
 - Vol. 4/No. 3, November 2013
 - Vol. 4/No. 4, December 2013
 - Vol. 5/No. 1, March 2014
- Past issues

http://www.wmo.int/pages/prog/sat/ra2wigosproject-intro_en.php

4th Asia/Oceania Meteorological Satellite Users' Conference

- The conference was held in Melbourne, Australia from 9-11 October 2013.
- The conference was hosted and sponsored by the Australian Bureau of Meteorology (AuBOM) and was co-sponsored by CMA, JMA, KMA and WMO
- The conference was preceded by a two day training event at the AuBOM training facilities and brought together participants from Region II and V.

III-2 Future Plan

Supportive activities for preparation of satellite data users to the new generation of geostationary meteorological satellites


- The new generation geostationary meteorological satellites such as Himawari-8, FY-4A, GEO-KOMPSAT-2A are planning to be operated from next year, 2015.
- The RA II WIGOS Project to develop support for NMHSs in satellite data, products and training will support for preparation of the NMHSs in RA II especially developing countries including LDCs to the new satellites.
- It will involve user training, guidance to upgrade processing software and hardware, information and tools.

Issuance of quarterly newsletters is also continued

III-2 Future Plan (cont.)

- 5th Asia/Oceania Meteorological Satellite Users' Conference
 - CMA will host the fifth AOMSUC in Shanghai in October of 2014.
 - The training event is planned at the time of the meeting like as AOMSUC-3 and AOMSUC-4, the RA II WIGOS Project to develop support for NMHSs in satellite data, products and training will cooperate in it with CMA.

- 3rd Meeting of the Coordinating Group of the RA II WIGOS Project
 - The third meeting of the Coordinating Group of the RA II WIGOS Project will be held in 2015 on the occasion of the sixth AOMSUC in Japan.
 - The training event using new satellite data will be also planned by JMA on the occasion of the Conference.



Thank You

