

STATUS OF CURRENT AND FUTURE RUSSIAN METEOROLOGICAL SATELLITE SYSTEMS by Roscosmos / Roshydromet

Presented to CGMS-47 plenary session

Coordination Group for Meteorological Satellites



2019

Objectives: Hydrometeorological Satellite Observation System

HYDROMETEOROLOGY AND GEOPHYSICAL MONITORING

- atmosphere and ocean monitoring and forecasting;
- ice cover monitoring for navigation in Arctic and Antarctic regions;
- space weather information service;
- ground-based observation data collection and retransmission via satellite.

DISASTER MONITORING

- disaster features detection;
- disaster impact /damage assessment;
- risk areas examination, including an assessment of probability and scale of disaster.

CLIMATE MONITORING

- climate, ocean and landscape changes studies based on radiation balance, cloud cover, ozone layer, cryosphere, sea surface temperature and ocean color, vegetation cover data, etc.

ENVIRONMENTAL POLLUTION MONITORING

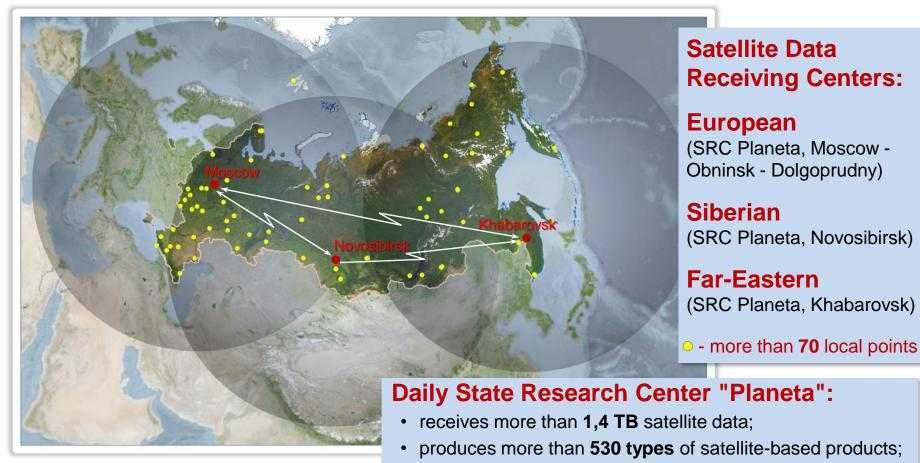
- environmental pollution monitoring for atmosphere, land surface and ocean;
- assessment of risk areas for spreading contamination, including radioactive contamination.



Coordination Group for Meteorological Satellites - CGMS

Ground Segment of Earth Observation Satellite System

Core Centers of the Integrated Geographically Distributed Information System of Earth Remote Sensing (IGDIS ERS)



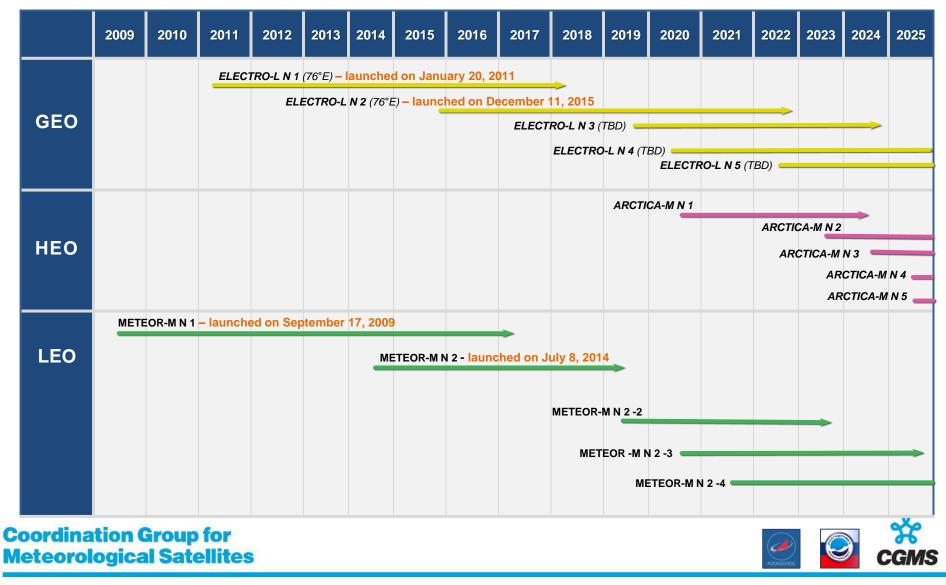
• provides data for more than 560 federal and regional users.



Coordination Group for Meteorological Satellites - CGMS

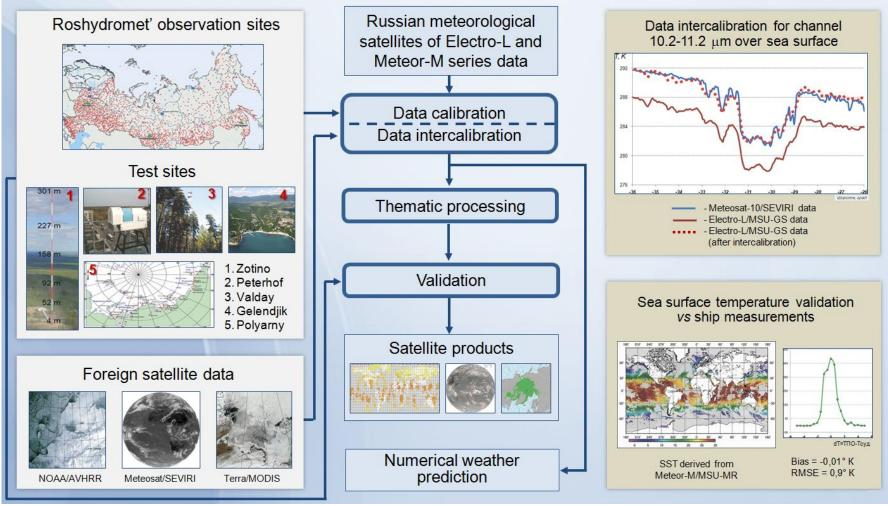
Russian Meteorological Satellite Systems

(Federal Space Program for 2016-2025)



CAL/VAL System for Satellite Data and Products

Standard measurements



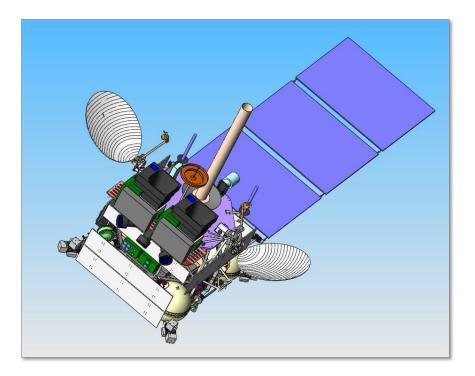
Coordination Group for Meteorological Satellites



Cal/val examples

Status of Current GEO Satellite Systems

ELECTRO-L General Design



Russian geostationary satellite Electro-L N2 — on **11 December 2015** Three-axis high-precision stabilization In-orbit mass — 1500 kg Payload mass — 370 kg Lifetime — 10 years Longitude — 76°E, 14.5°W, 165.8°E Data dissemination format — HRIT/LRIT Image repeat cycle — 30/15 min

Mission objectives

- Operational observation of the atmosphere and the Earth surface
- Heliogeophysical measurements
- Maintaining Data Collection System and COSPAS/SARSAT Service



MSU-GS Basic Characteristics

Parameter	Value	
Number of channels VIS IR	10 3 7	
Spectral channels (µm)	0.5-0.65; 0.65-0.80; 0.8-0.9; 3.5-4.0; 5.7-7.0; 7.5-8.5; 8.2-9.2; 9.2-10.2; 10.2-11.2; 11.2-12.5	
Image frame (deg x deg)	$20 \pm 0.5 \text{ x } 20 \pm 0.5$	
HRIT spatial resolution at sub-satellite point (km)	1.0 (VIS); 4.0 (IR)	
S/N ratio for VIS channels	≥ 200	
$\begin{array}{llllllllllllllllllllllllllllllllllll$	0.2 0.1 0.1	
Power (W)	≤ 150	
Mass (kg)	158	
Lifetime of basic and reserve units (years)	10	
ordination Group for teorological Satellites		ୁ ଜନ୍ମ

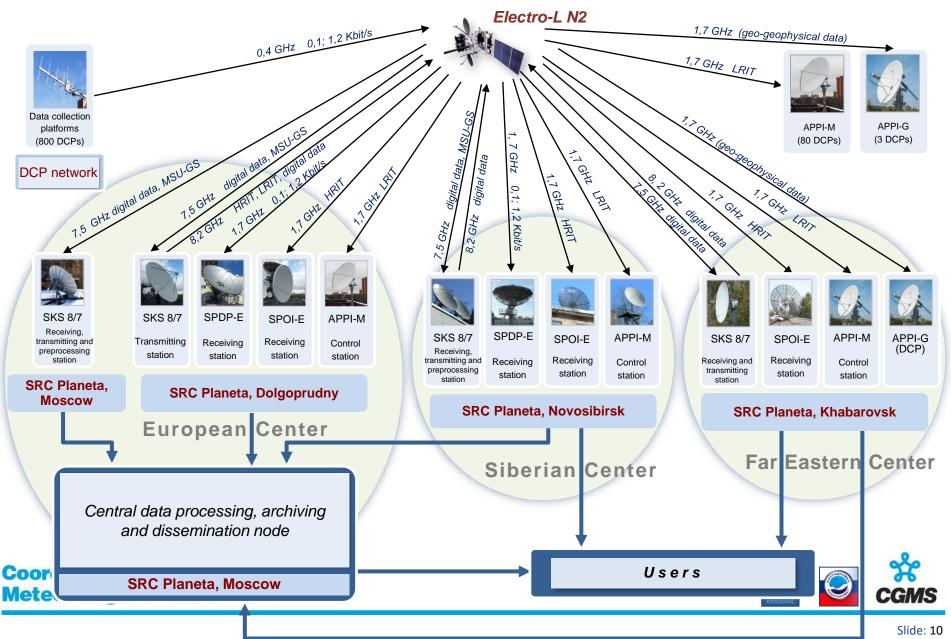
Status of Electro-L N2

Multi-channel scanning radiometer – geostationary (MSU-GS) is functional with limitations (12 mkm channel is out-of-order);

- > Data collection system (DCS) is functional;
- Heliogeophysical measurements suite (GGAK) instrument is functional;
- HRIT/LRIT data is being distributed via the land channels, including Internet channels;
- COSPAS-SARSAT system is functional.



Core Ground Segment for Electro-L



Russian Data Collection System based on geostationary satellites

Luch-5B (95°E) Electro-L (76°E)

DCS comprises of the network of DCPs at Roshydromet observation sites, relay transponders at Russian geostationary satellites of Electro and Luch series, and ground reception stations at SRC Planeta centers. The system will be further complemented with the launch of highly elliptical orbit satellites of Arctica series.

Data is currently being collected from 634 Roshydromet' observation sites (•••), including difficult to access (•) stations (127), and hydrological (•) sites (41).







European center

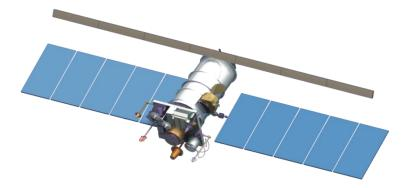
Siberian center SRC Planeta

Status of Current LEO Satellite Systems

METEOR-M General Design



Russian meteorological satellite Meteor-M N2 was launched on July 8, 2014



In-orbit mass – 2700 kg
Payload mass – 1200 kg
Lifetime – 5 years
Orbit – Sun-synchronous
Altitude – 820 km
Data dissemination format – HRPT/LRPT

Meteor-M N 2 Basic Instruments Specifications

Instrument	Application	Spectral band	Swath- width (km)	Resolution (km)
MSU-MR Low-resolution multi-channel scanning radiometer	Global and regional cloud cover mapping, ice and snow cover observation, forest fire monitoring	0,5 – 12,5μm (6 channels)	2900	1 x 1
KMSS Visible spectrum scanning imager	Earth surface monitoring for various applications (floods, soil and vegetation cover, ice cover) 0,4-0,9 μm (3+3 channels)		450/900	0,05/0,1
MTVZA-GY Imager-sounder (module for temperature and humidity sounding of the atmosphere)	Atmospheric temperature and humidity profiles, SST, sea level wind, etc.	10,6-183,3 GHz (26 channels)	1500	16 – 90
IKFS-2 Advanced IR sounder (infrared Fourier- spectrometer)	Atmospheric temperature and humidity profiles	5-15 μm	2000	35
"Severjanin-M"* X-band synthetic aperture radar	All-weather Ice coverage monitoring	9500-9700 MHz	600	0,5/1
GGAK-M Heliogeophysical measurements suite	Heliogeophysical data			
BRK SSPD Data collection system (DCS)	Data retransmission from DCPs			



Advanced IR Sounder IKFS-2



Parameter	Units	Value
Spectral range: wavelength wave number	μm cm⁻¹	5-15 2000-665
Reference channel wavelength	μm	1.06
Maximum optical path difference (OPD)	mm	17
Angular size of FOV	mrad	40 x 40
Spatial resolution (at sub-satellite point)	km	35
Swath width and spatial sampling	km	2500, 110 2000, 100
Duration of the interferogram measurement	S	0.5
Mass	kg	45-50
Power	W	50



Spectral range	Absorption band	Application
665 to 780 cm ⁻¹	CO ₂	Temperature profile
790 to 980 cm ⁻¹	Atmospheric window	Surface parameters (T_s, $\epsilon_{_{\! V}}),$ cloud properties
1000 to 1070 cm ⁻¹	O ₃	Ozone sounding
1080 to 1150 cm ⁻¹	Atmospheric window	T_s, ϵ_v ; cloud properties
1210 to 1650 cm ⁻¹	H ₂ O, N ₂ O, CH ₄	Moisture profile, CH ₄ , N ₂ O, column amounts



Status of Meteor-M N2

- MSU-MR instrument is fully functional;
- MTVZA-GY instrument has failed in 2017;
- KMSS instrument is fully functional;
- IRFS-2 instrument is fully functional;
- Severjanin instrument is functional with limitations;
- **DCS** is functional;
- LRPT transmission is functional;
- **GGAK-M** is functional.



Meteor-M N2 Data Dissemination

1. Direct broadcast

MSU-MR data are currently being disseminated at 1.7 GHz band in direct broadcast mode (HRPT-like). Data format description is available at SRC Planeta WEB-site http://planet.iitp.ru/english/spacecraft/meteor_m_n2_structure_eng.htm

2. Global data access

The IKFS-2 data is available to EUMETSAT in near-real time via landline.

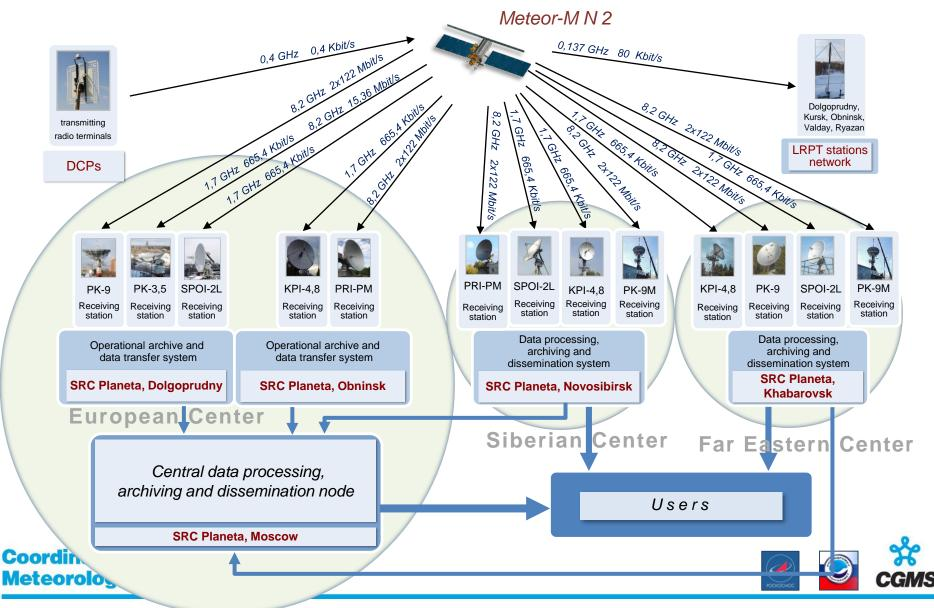
3. L2 products access

Some L2 products are regularly generated by SRC Planeta and can be accessed via SRC Planeta WEB-site.





Core Ground Segment for Meteor-M N 2



Status of Future GEO Satellite Systems

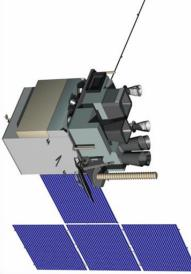
Coordination Group for Meteorological Satellites



- The launch dates for: Electro-L N3 2019; Electro-L N4 2021; Electro-L N5 – 2022.
- The Electro-L N 3, 4, 5 payload is similar to the Electro-L N 2, but with improved instrument performance.
- \blacktriangleright Orbital positions: for Electro-L N3, 4, 5 TBD.



Electro-M (3-rd generation)



Mission objectives

- Operational observation of the atmosphere and the Earth surface (MSU-GSM, IRFS-GS, ERBR, LM, GGAK-E/M)
- Heliogeophysical measurements
- Maintaining Data Collection System and COSPAS/SARSAT Service

Parameter	Value
Electro-M N 1 longitude Electro-M N 2 longitude Electro-M N 3 longitude	14,5º W 76º E 165,8º E
MSU-GS-M channels	20
MSU-GSM spatial resolution at sub-satellite point, km - VIS and NIR - IR	0,5 2
MSU-GSM scan period, min - regular mode (full Earth disk) - rapid mode (fragments of the Earth disk)	15 5
Mass, kg	1870
Expected lifetime, years	10



Electro-M Basic Payload

- MSU-GSM (Multichannel scanning unit Geostationary-M) instrument, providing full Earth disk measurements in 20 channels (VIS, NIR, IR) with 10 min period between scanning sessions and spatial resolution about 0,5 km for VIS and 2,0 km for IR channels at sub-satellite point;
- IKFS-GS (Infrared Fourier-transform Spectrometer Geostationary) instrument providing measurements in 3.7 - 6 μm and 8.3 - 15.4 μm spectral bands with 4 km spatial resolution (at sub-satellite point). The spectral resolution is about 0,625 cm⁻¹. Repeat cycle is 1 hour.
- ERBR (Earth Radiation Budget Radiometer) instrument, providing measurements in 0.32 ...4.0 and 0.32 ...30.0 µm spectral bands with spatial resolution ≤ 50 km every 5 min.
- \geq LM (Lightning Mapper) instrument, providing continuous detection at 777,4 μ m.
- GGAK-E/M (Geliogeophysical instrument suite) modernized GGAK-E.
- BRTK-M on-board radio-retransmitting suite, providing data downlink in UHF and SHF bands.






Status of Future LEO Satellite Systems

Future LEO Satellite Orbit

Orbit	Satellite	Time, ETC	Height	Launch date	Payload
SSO	METEOR-M N2-2	15.00 ↑	815,2 km	2019	MSU-MR, MTVZA, IKFS-2, KMSS, DCS, COSPAS-SARSAT Dissemination: HRPT, LRPT
SSO	METEOR-M N2-3	09.00 ↓	820,7 km	2020	MSU-MR, MTVZA, IKFS-2, KMSS, DCS, COSPAS-SARSAT,
SSO	METEOR-M N2-4	15.00 ↑	820,7 km	2021	METEOSAR, GGAK-M2 Dissemination: HRPT, LRPT



Meteor-MP



Spacecraft mass: 3300 kg, deployed size: 21,5×3,2×4,4 m

Coordination Group for Meteorological Satellites



METEOR-MP Basic Payload (Meteorological)

- Low-resolution multi-channel scanning radiometer;
- Visible spectrum scanning imager (moderate resolution multispectral imaging system);
- Infra-red Fourier-transform spectrometer;
- Atmospheric composition spectrometer;
- Microwave imager-sounder
 - (module for temperature and humidity sounding of the atmosphere);
- Side-looking radar system;
- Radio-occultation instrument;
- Data collection system;
- Heliogeophysical instruments suite;
- 137MHz data downlink system;
- 1.7GHz data downlink system;
- X-band data downlink system.



Status of Future HEO Satellite Systems

Coordination Group for Meteorological Satellites - CGMS

Arctica-M

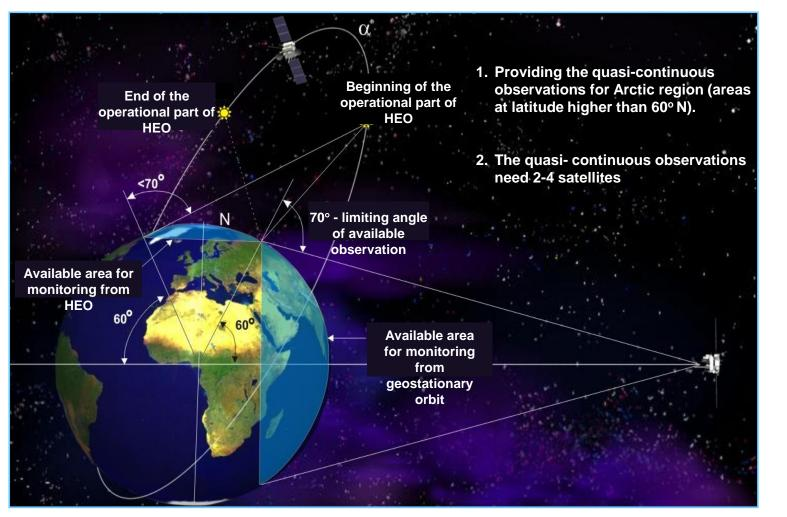


Coordination Group for Meteorological Satellites

Parameter	Value
Orbit:	
Apogee, km	40000
Perigee, km	1000
Inclination, deg	63,4
Period, h	12
Full number of MSU-A spectral channel	10
Spectral range, µm	from 0,5 to 12,5
Resolution (at nadir):	
- VIS-channel, km	1
- IR-channel, km	4
Frequency of Arctic region' observation, min:	
- regular mode	30
- frequent mode	15
Spacecraft mass, kg	2000



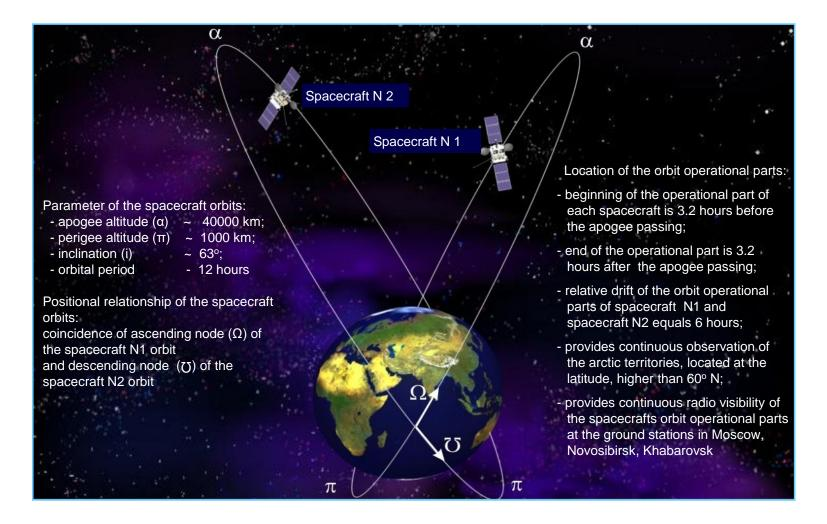
Highly Elliptical Orbit (HEO) for Arctic Observations



Coordination Group for Meteorological Satellites



Space System Ballistic Configuration





Arctica-M Basic Payload

- The multichannel scanning unit MSU-GS/HE, 10 spectral channels (3 VIS and 7 IR channels);
- The heliogeophysical instruments suite GGAK-HE, providing the heliogeophysical measurements at the "Molnia" orbit;
- The on-board radio-retransmitting complex BRTK-HE, providing data downlink in UHF and SHF bands;
- The on-board data collection system (BSSD-HE).

The launch of the first satellite of Arctica series is scheduled for 2020.



Thanks for attention!

Coordination Group for Meteorological Satellites

