

ICWG Key Recommendations to CGMS

Presented to CGMS-50 Plenary Session, Agenda Item 4.7

Andrew Heidinger, NOAA/NESDIS and Karl-Göran Karlsson, SMHI





ICWG Summary

- The ICWG held a virtual intersessional meeting in September 2021. The meeting was hosted by EUMETSAT. ICWG plans for another intersessional meeting in 2022 and an in-person meeting in 2023.
- The ICWG continues to be organised with 4 semipermanent sub-working groups (Algorithms, Assessments, Weather Applications and Climate Applications).
- Intercomparisons of cloud products remain an important activity of ICWG. The ICWG maintains a library of Golden Days that includes SEVIRI, HIMAWARI-8 and now GOES-16.
- New ICWG web site: https://www.icare.univlille1.fr/hosted-content/crew/index.php/Welcome

CREW 1 2007 - 25 ppl



ICWG-2 2019 - 75 ppl





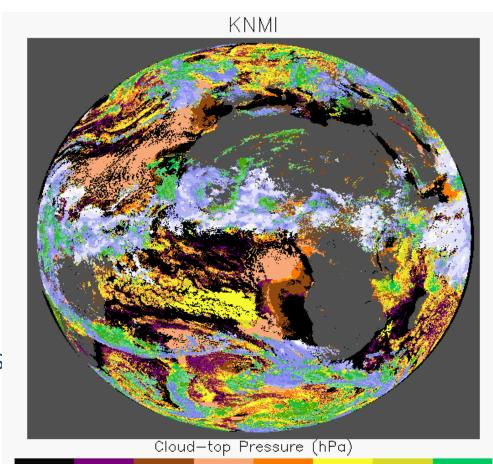
STATUS OF THE PREVIOUS CGMS RECOMMENDATIONS

HLPP 4.2.5: Develop best practices for evaluation and validation of cloud properties.

CTP values from agencies for same SEVIRI Image

- We suggest that this recommendation be modified to read: Assess the cloud properties generated from the geostationary and polar orbiting imagers and pursue best practices that lead to improved consistency and accuracy across the globe and the georing.
- This action shows the heritage to the former Cloud Retrieval Evaluation Workshops (CREW).
- The ICWG is collaborating with the IWWG on analyzing the data from GOES
 -16 on October 20, 2019.
- Funding from space agencies is critical and appreciated for these analyses.

Coordination Group for Meteorological Satellites



900

350

450

400

850

300

800

250

700

200

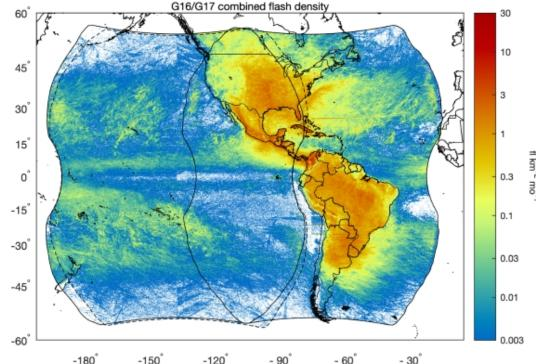
150

STATUS OF THE PREVIOUS CGMS RECOMMENDATIONS

A47.16: ICWG to organise a dedicated session (0.5-1 day) on lightning observations from space (calval, algos, applications and products)

Decided to merge this topical group with the severe weather topical group.

- Led by Scott Rudlosky (NOAA) and Jochen Grandell (EUMETSAT).
- Scott Rudlosky showed examples of the rapid progress in development of new GLM applications.
- Jochen Grandell and Sven-Erik Enno from EUMETSAT then introduced the status and the technical details of the MTG Lightning Imager
- The design is quite different from the GLM instrument. Most noteworthy is that measurements will sub-divide the MSG disk into four sectors.



Accumulated flash densities (flashes per month) from combined GLM data of the GOES-16 and GOES-17 satellites (from Rudlosky and Virts, 2021).


Coordination Group for Meteorological Satellites



STATUS OF PREVIOUS CGMS RECOMMENDATIONS

R47.04: ICWG and IWWG: ICWG to work with IWWG on the golden days observations to provide cloud height uncertainty for AMV applications

- Most operational Atmospheric Motion Vectors (AMVs) derived from VIS/IR imagers use cloud height estimates from cloud product algorithms.
- Cloud height performance is key driver of the AMV accuracy and its impact to NWP.
- In recognition of this interdependence, the IWWG and ICWG have formed a joint group to address the optimization of the cloud heights for the AMV application.
- ICWG and IWWG seek participation from all AMV + Cloud Height generators.
- ICWG and IWWG now share analysis of the same Golden Day data sets.



GOES-17 AMVs from 11 micron (J. Daniels, NOAA)






NEW CGMS RECOMMENDATIONS

Space Agencies participate as desired in the formulation and testing of the ISCCP-NG L1g and testing of L2 Cloud Products

Example L1g RGB Imagery Martin Stengel, DWD

- ISCCP-NG is a pilot project from WCRP/GEWEX to make a next generation of the International Cloud Climatology Project (ISCCP).
- Motivation is to exploit the vast new capabilities of the current and future geostationary imagers.
- A team from CIMSS, NESDIS, DWD and JMA have developed a gridded Level-1 (L1g) that combined all GEO data into a standard GEO-RING.
- Sample data and code are at cimss.ssec.wisc.edu/isccp-ng
- ISCCP-NG welcomes more involvement from other space agencies.



Add CGMS agency logo here (in the slide master)

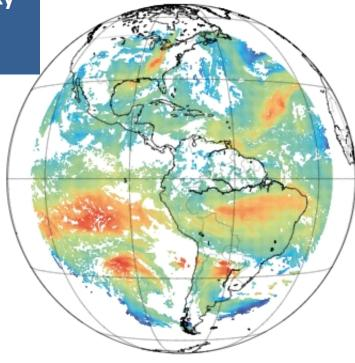
Coordination Group for Meteorological Satellites

NEW CGMS RECOMMENDATIONS

ICWG invites users and generators of the Clear and All-sky Radiance Products to coordinate with ICWG to compare and improve product quality.

- Space agencies create an All-Sky Radiance (ASR) for NWP data assimilation. Clear-Sky is included.
- ASR uses cloud detection and height products from space agencies.
- ASR is used by all NWP centers since 2018.
- ASR format follows conventions from EUMETSAT.
- ICWG recommends that the cloud products used in ASR generation be compared and best practises developed for this application.
- ICWG will coordinate with ITWG.

GOES-16 CSR from Chris Burrows, ECMWF



236 240 244 248 252 256 260 264 Brightness temperature (K)

GOES-16 water vapour channel data. Clear-sky radiances as measured by the 7.0 µm water vapour channel of GOES-16 at 00:00 UTC on 26 July 2018.

Add CGMS agency logo here (in the slide master)



Coordination Group for Meteorological Satellites

ICWG management and plans for ICWG-3

- The next official ICWG workshop, ICWG-3, should have taken place this year (2022). Although it would be theoretically possible to hold the workshop in 2022, the surge in post-pandemic meetings has made this problematic.
- Our approach is to hold another intersessional meeting in the summer of 2022 and plan for an in-person ICWG-3 in 2023. Our target venue remains EUMETSAT headquarters in Darmstadt.
- There is also a need to install new co-chairs of ICWG at ICWG-3. Both current co-chairs will resign at that time. We have two candidates: Kerry Meyer(NASA) and Martin Stengel (DWD). Andrew Heidinger is also volunteering to become the new ICWG rapporteur. We would like to finalize these changes.
- New site: https://www.icare.univ-lille1.fr/hostedcontent/crew/index.php/Welcome



Backup Material



Summary of Other Previous CGMS Recommendations

- Dr Michael Pavolonis of NOAA is the lead of SCOPE-Nowcasting and will serve as a
 liaison between SCOPE-Nowcasting and the ICWG Topical Group on Severe Weather.
- CGMS members to consider introducing multi-sensor (satellite and ground-based measurements) applications for convective nowcasting when developing/updating product requirements.
- ICWG to work with IWWG on the golden days observations to provide cloud height uncertainty for AMV applications.
- IWWG chose October 20, 2019 as its Golden Day and the ICWG is analyzing the CTP data from the space agencies. A presentation will be made at the AMS Meeting in Madison, WI in August 2022.
- CGMS agencies to continue operating conically-scanning passive MW sensors in an early afternoon orbit as well as in a dusk/dawn orbit in order to maintain this unique long-term time series. Progress was made in the interaction of the ICWG

Coordination Group for Meteorological Satellites

OTHER NEW RECOMMENDATIONS FOR CONSIDERATION BY CGMS

- The topical group on Cloud Modelling should offer its services to the Height/Winds Inter-comparison activity, especially regarding the multi-layer scene performance.
- Climate Data producers should adopt a uniform data description (e.g., in the form of standardized fact sheets) to create a better overview of existing cloud climate data records. It was also recommended for this topical group to focus on one common study area in advance of each individual ICWG event.
- Stereo cloud height producers should be invited to contribute to the activities of the topical group of Height/Winds.

