

CGMS-47 IOC-WP-01 (Plenary Session 3.3.1) In Response to CGMS-46 Plenary Action 46.12 (HLPP 3.6)

Satellite Data Requirements for UN Decade of Ocean Science for Sustainable Development 2021-2030

David Halpern

NASA Jet Propulsion Laboratory, California Institute of Technology





Intergovernmental Oceanographic Commission





Joint Technical Commission on Oceanography and Marine Meteorology

**Coordination Group for Meteorological Satellites** 

Copyrighted 2019 California Institute of Technology. Government sponsorship acknowledged.



CGA

### Abstract

The United Nations (UN) Decade of Ocean Science for Sustainable Development 2021-2030 intends to enhance the system of ocean observing systems at local, regional and global dimensions, known as the Global Ocean Observing System (Fischer et al., 2019). Societal applications include three UN instruments: Sendai Framework on Disaster Risk Reduction, Agenda 2030 Sustainable Development Goals (SDG), and Paris Climate Agreement (PCA). This paper provides examples of the critically important role of satellite data in the successful implementation of research and services for forecasting hurricane intensification, storm surge, and tsunami inundation related to Sendai; ship routing forecasting and sea level trend related to PCA; and coastal ocean eutrophication related to SDG 14 known as Life Below Water. Accurate ocean forecasts are a foundational element of progress of ocean science, technology and services for the UN Decade of Ocean Science for Sustainable Development. The paper demonstrates that generation of new knowledge and improved forecast/prediction skill will require sustained, high-spatial and temporal resolution satellite ocean observations for ocean exploration and scientific discovery and for initialization and verification of forecast/prediction schemes. A recommendation is made to establish a joint CGMS – WMO-IOC (via JCOMM) coordination mechanism to mutually enhance CGMS weather-and-climate activities with activities of the UN Decade for Ocean Science for Sustainable Development. **Meteorological Satellites** 

### History of JCOMM Ocean Satellite Data Activity (1/2)

- JCOMM-4 Assembly, 28-31 May 2012, Yeosu (Republic of Korea)
  - SFSPA\* established Task Team on Satellite Data Requirements (TT-SAT)
    - Annual guidance on satellite oceanography to CGMS (2011-2018)
      - CGMS-46 (2018) Halpern, D., C.-Y. Chung, M. Kachi, Y. Kurihara, T. Kitajima, S. Omori, R. Kumar, S.-S. Picart and H.-M. Zhang. Geostationary Satellite Measurements of Essential Ocean Variables.
      - CGMS-45 (2017) Halpern, D., S. Abdalla, J.-R. Bidlot and K. Ichikawa. Satellite Measurements of Ocean Surface Waves.
      - CGMS-44 (2016) Halpern, D., M. Drinkwater, W. Meier and H. Melling. Satellite Sea Ice Measurements in the Arctic Ocean.
      - CGMS-43 (2015) Halpern, D., J. Font and G. Lagerloef. Aquarius and SMOS Sea Surface Salinity Measurements: A Review of Initial Results.
      - CGMS-42 (2014) Halpern, D., E. Bayler and T. Dickey. Ocean Biology Impacts on Weather Forecasting and El Niño Prediction.
      - CGMS-41 (2013) Halpern, D. and L.-L. Fu. Satellite Global Ocean Surface Topography Measurements: Challenges and Opportunities.
      - CGMS-40 (2012) Halpern, D. Ocean Surface Vector Wind: Research Challenges and Operational Opportunities.
      - CGMS-39 (2011) Halpern, D. Sea Surface Temperature for Numerical Weather Prediction.

JCOMM TT-SAT disbanded itself in 2017

#### **Coordination Group for**

Meteorological Satellites \* SFSPA = Services and Forecasting Systems Program Area



# History of JCOMM Ocean Satellite Data Activity (2/2)

- JCOMM-5 Assembly, 25-29 October 2017, Geneva
  - SFSPA established JCOMM Satellite Data Coordinator with two ToR
    - Coordinate such activities within JCOMM and act as a JCOMM liaison with WMO CBS ET-SAT and IPET-SUP and with CEOS and CGMS
    - ✤ Report to the chair of the SFSPA Coordination Group
  - May 2018 WMO appointed David Halpern to be JCOMM Satellite Data Coordinator
- JCOMM Satellite Data Coordinator
  - Establish annual projects
    - 2019 Satellite data requirements for UN Decade of Ocean Science for Sustainable Development
      - $\circ~$  Jun 2018 CGMS-47 concurred
      - $\circ$  Jul 2018 IOC Albert Fischer concurred
      - $\circ~$  Sep 2018 SFSPA CG concurred



### **Organizational Themes**

- UN Sendai Framework for Disaster Risk Reduction (Mar 2015)
  - Reduce disaster risk
    - Marine transportation
    - Storm surge forecasting
    - Tsunami forecasting

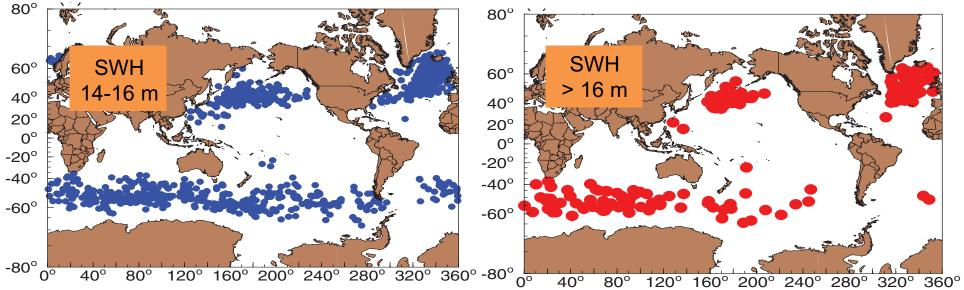


- UN Agenda 2030 Sustainable Development Goals (Sep 2015)
  - ➢ Goal 14 Life below water
    - Coastal ocean eutrophication
- UNFCCC Paris Agreement (Dec 2015)
  - Mitigation and adaptation actions
    - o Ship routing forecasting
    - $\circ$  Sea level trend





### Sendai Framework DRR (1/4): Marine Transportation

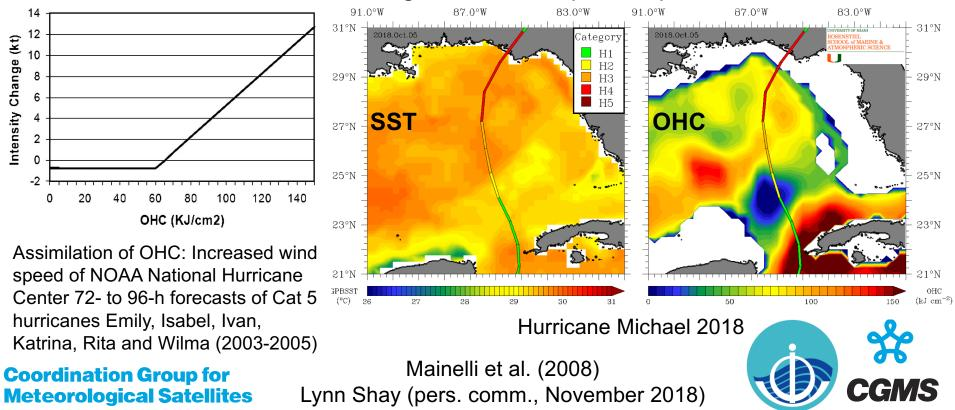


- JCOMM project to describe very extreme sea state (VESS) •
- VESS = significant wave height (SWH) > 14 m •
- SWH = mean trough-to-crest height of the highest third waves = 4 times standard deviation of surface height = 4 times integral of wave spectrum
- VESS climatology 1991-2010 with satellite altimeters ( $\Sigma$  orbits > 5000) ٠
  - could not be achieved with in-situ data because ships avoid heavy seas
  - SWH(18-20 m) occurred 17 times; SWH(> 20 m), 3 times; SWH(max) = 20.6 m
  - GlobWave archive: ERS-1, ERS-2, ENVISAT, GFO, Jason-1, Jason-2, TOREX
- Heavy seas cause ~30% of major ship problems **Coordination Group for** Meteorological Satellites

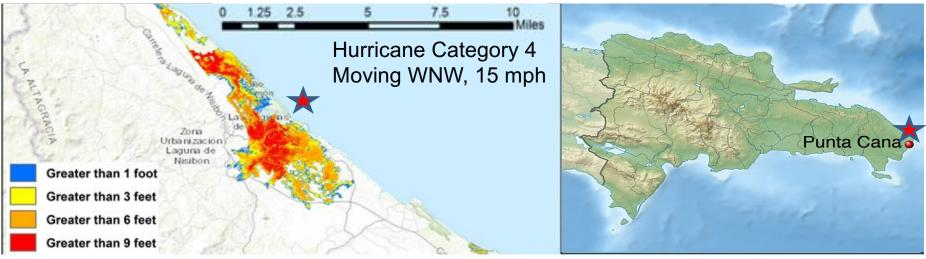
Cardone et al. (2015)

# Sendai Framework DRR (2/4): Hurricane Forecast

- OHC =  $\int c_p \rho T(z) dz$  from z=0 to z=depth of isotherm, e.g., 26°C
- High OHC (thick ocean mixed layer) beneath hurricane = large heat reservoir, which reduces SST cooling from thermocline
- Sparse real-time in-situ data requires satellite ocean surface topography data, combined with climatological-mean depth of specific isotherm



# Sendai Framework DRR (3/4): Storm Surge Services



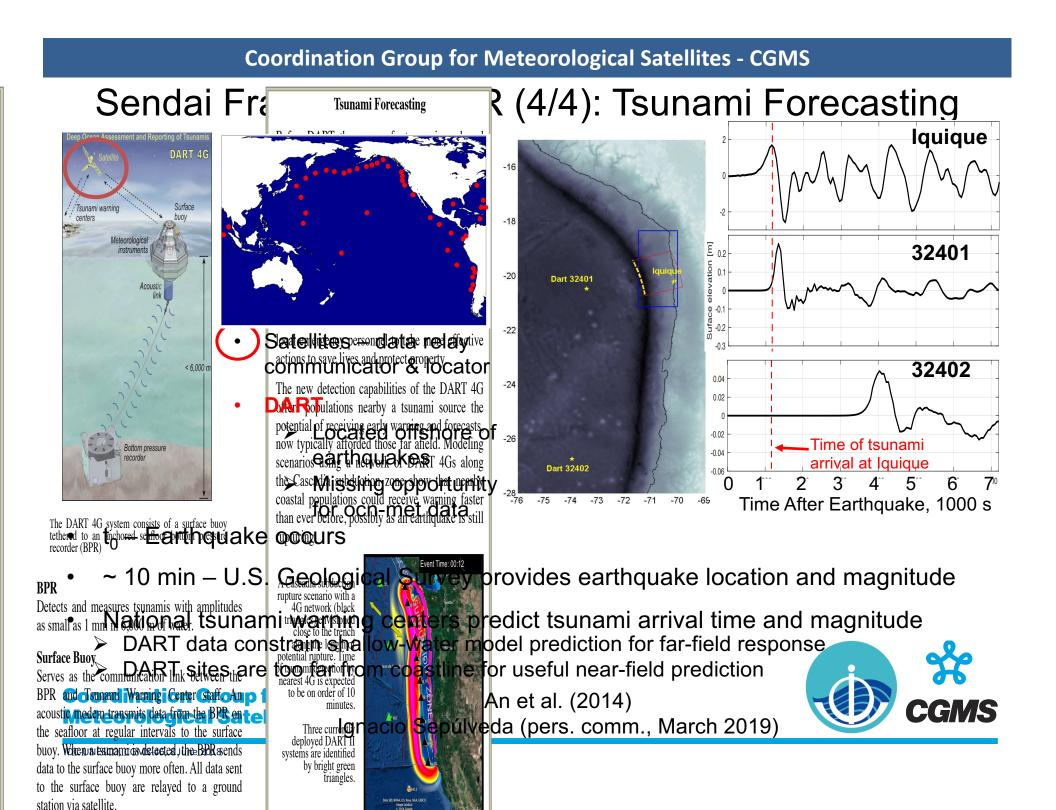
### Coastal Inundation Forecasting Demonstration Project (CIFDP)

- JCOMM + WMO Commission for Hydrology
- Hispaniola (Haiti and Dominican Republic) + 3 other regions
- Forecast providers worked with end-user community
- Developed easy-to-use early warning system for coastal flooding
  - o Computed a priori maximum envelopes of coastal flooding
    - ✤ ALOS, ASTER, SRTM, & TANDEM-X measurements of height for DEM
    - Simulated ~ 16,000 hypothetical storm surges from hurricane category

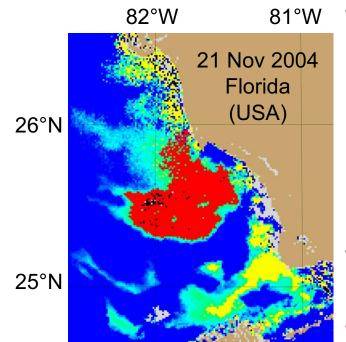
1-5 moving at different speeds in a variety of directions

**Coordination Group for Meteorological Satellites**  WMO (2018), WMO Media News (2018, 2019), Zhang et al. (2019)





# SDG 14.A: Increase Knowledge of Ocean Health



- Predictive skill 1-3 days

   65% 85%
- Coastal respiratory irritation forecast
  - HAB & surface wind

#### **Coordination Group for Meteorological Satellites**

- Locate offshore presence of potential harmful algal bloom (HAB) with ocean color sensors (SeaWiFS, MODIS, MERIS, ...)
  - Period of occurrence = August January
  - **Blue** = no Chl-*a* anomaly
  - Cyan/Green = Chl-a anomaly > 0 mg m<sup>-3</sup>
  - Yellow = Chl-a anomaly > 1 mg m<sup>-3</sup>
- Chl-a anomaly = observed Chl-a at a specific time minus average Chl-a over previous 60 days
  - Red = HAB prediction
    - Chl-*a* > 1 mg m<sup>-3</sup>
    - o In-situ determination of Karenia brevis cells
    - Wind-generated transport at the coast
      - > Upwelling brings *K. brevis* to surface
      - > Downwelling brings *K. brevis* to coast
    - Patch > 30 km<sup>2</sup>, not coast-wide

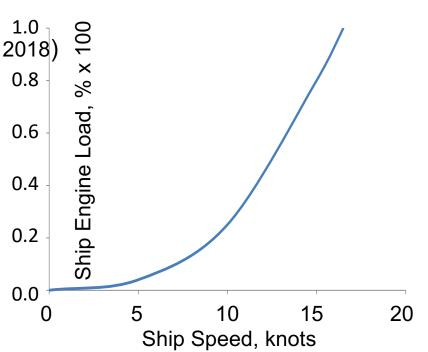
Stumpf et al. (2009), Tomlinson et al. (2004) Richard Stumpf (pers. comm., April 2019)



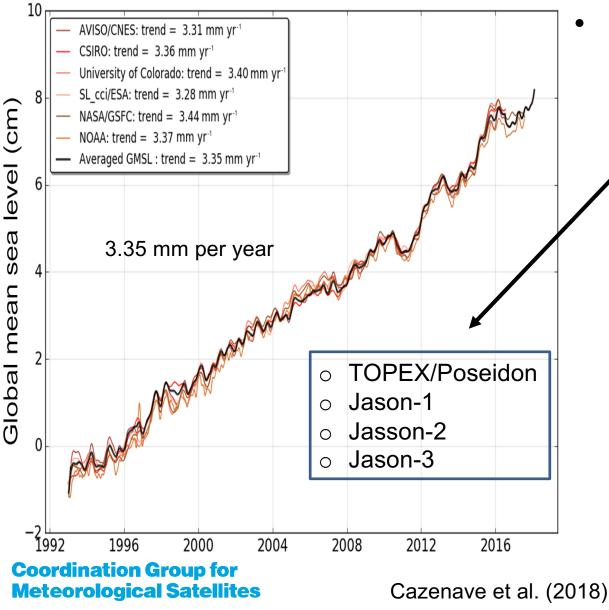
# Paris Agreement (1/2): Ship Routing Forecasting

- Optimal strategy (Arslan et al., 2015)
  - Wind, wave and current forecasts
    - Reduce voyage costs (BAMS 1982)
    - 2-4% fuel & GHG reduction (Motorship, 2018)
  - Ship motion performance
  - Maximize safety
  - Minimize fuel consumption
    - 50-60% of ship operating cost
  - Minimize GHG emissions (IMO 2018)
    - Shipping 3% of global emissions
    - Tripling of shipping expected by 2050
  - Maximize profits
  - Maximize certainty of arrival time
    - $\circ$   $\,$  Port berth, loading, unloading  $\,$
- Dynamic routing strategy (Andersson and Ivehammar, 2016)
  - Ship alters route based on shared information on movements of other ships





# Paris Agreement (2/2): Global Mean Sea Level Trend



- Satellite observing systems
  - Reference missions provide the most
  - accurate long-term stability at global and regional scales and are all on the same T/P ground track
  - Additional mission data poleward of 66° and increased resolution
    - ERS-1, ERS-2,
       Envisat, Sentinel-3A,
       Geosat Follow-on,

SARAL/AltiKa



IOC-UNESCO, CGMS-46, 8 June 2018

### Key issues of relevance to CGMS

- Ocean economy generates US\$3 trillion for world economy.
- CGMS satellite data providers are critically important for a successful UN Decade of Ocean Science for Sustainable Development to accelerate enhanced ocean science for:
  - Healthy ocean
  - Predicted ocean
  - Safe ocean
  - Productive ocean
  - Responsible ocean stewardship
  - Accurate, transparent and accessible ocean information
  - New era of ocean science for a better world
- UN Decade will significantly accelerate contributions to CGMS weather-and-climate themes.

**Coordination Group for Meteorological Satellites** 

Pendleton et al. (2019)



2021 United Nations Decade of Ocean Science for Sustainable Development

## To be considered by CGMS



- Establish joint CGMS WMO-IOC (via JCOMM) coordination mechanism to mutually enhance CGMS weather-and-climate activities with activities of the UN Decade for Ocean Science for Sustainable Development
  - Receive annual briefing on the UN Decade of Ocean Science for Sustainable Development
  - Sustain satellite and in situ system of ocean observing systems
  - Utilize geostationary meteorological satellites for ocean observations
  - Enhance data acquisition for special observing periods
  - Add CGMS-relevant ocean measurements to tsunami watch infrastructure
  - Add HAB toxic aerosols to coastal air pollution forecasts



### References (1/3)

- An, C., I. Sepúlveda and P. L.-F. Liu (20124) Tsunami source and its validation of the 2014 Iquique, Chile, earthquake. *Geophysical Research Letters*, *41*, 3988-3994, doi:10.1002/2014GL060567.
- Andersson, P. and P. Ivehammar (2016) Cost benefit analysis of dynamic route planning at sea. Transportation Research Procedia, 14, 193-202. doi:10.1016/j.trpro.2016.05.055.
- BAMS (1982) Long-range weather forecasts can educe voyage time and costs. *Bulletin of the American Meteorological Society*, 63, 329.
- Cazenave, A., and Co-authors (2018) Global sea-level budget 1993-present. *Earth System Science Data*, *10*, 1551-1590.
- Cardone, V., B. Callahan, H. Chen, A. Cox, M. Morrone and V. Swail (2015) Global distribution and risk to shipping of very extreme sea states ()VESS). *International Journal of Climatology*, 35, 69-84.
- Chen, S. and M. Curcic (2016) Ocean surface waves in Hurricane Ike (2008) and Superstorm Sandy (2012): Coupled model predictions and observations. *Ocean Modeling*, 103, 161-176.https://dx.doi.org/10.1016/j.ocemod.2015.08.005.
- ECMWF (2018) Anomaly correlation of ECMWF 500hPa height forecasts. https://www.ecmwf.int/en/forecasts/charts/catalogue/plwww\_m\_hr\_ccaf\_adrian\_ts?facets=u ndefined&time=2019011100.
- Fischer, A., J. Gunn and T. Tanhua (2019) The Global Ocean Observing System: 2030 Strategy. Intergovernmental Oceanographic Commission, Paris, 24 pp.
- IMO (2018) UN body adopts climate change strategy for shipping. http://www.imo.org/en/mediacentre/pressbriefings/pages/06ghginitialstrategy.a
   Coordination Group for
   Meteorological Satellites

### References (2/3)

- Lupu, C. (2017) Data assimilation diagnostics: Assessing the observations impact in the forecast. ECMWF Data AssimilationTraining Course, 29 March 2017.
- Mainelli, M., M. DeMaria, L. K. Shay and G. Goni (2008) Application of oceanic heat content ٠ estimation to operational forecasting of recent Atlanic category 5 hurricanes. Weather and Forecasting, 23, 2008, doi:10.1175/2007WAF2006111.1.
- Motorship (2018) Voyage optimization supersedes traditional weather routing. ٠ https://www.motorship.com/news101/ships-equipment/voyage-optimisation-supersedestraditional-weather-routing.
- Pendleton, L., M. Visbeck and K. Evans (2019) Accelerating ocean science for a better ٠ world: The UN Decade of Ocean Science for Sustainable Development 2021-2030. Information paper, Intergovernmental Oceanographic Commission, Paris, France, 10 pp. (https://on.unesco.org/2YlirC2)
- Stumpf, R. P., M. C. Tomlinson, J. A. Calkins, B. Kirkpatrick, K. Fisher, K. Nierenberg, R. ٠ Currier and T. T. Wynne (2009) Skill assessment for an operational algal bloom forecast system. Journal of Marine Systems, 76, 151-161. doi:10.1016/j.marsys.2008.05.016.
- Tomlinson, M. C., R. P. Stumpf, V. Ransibrahmanakul, E. W. Truby, G. J. Kirkpatrick, B. A. ٠ Pederson, G. A. Vargo and C. A. Heil (2004) Evaluation of the use of SeaWiFS imagery for detecting Karenia brevis harmful algal blooms in the eastern Gulf of Mexico. Remote Sensing of Environment, 91, 293-303. doi:10.1016/j.rse.2004.02.014.
- WMO (2018). CIFDP-Caribbean. WMO-IOC Joint Technical Commission on Oceanography ٠ and Marine Meteorology Technical Report 96, 20 pp. Available from World Meteorological Organization, Geneva, Switzerland.

## **Meteorological Satellites**



### References (3/3)

- WMO (2018). CIFDP-Caribbean. JCOMM Technical Report 96, 20 pp. Available from World Meteorological Organization at https://www.jcomm.info/index.php?option=com\_oe&task=viewDocumentRecord&docID=233 63.
- WMO Media News (2018) Coastal Flooding forecasts strengthened in Caribbean. https://public.wmo.int/en/media/news/coastal-flooding-forecasts-strengthened-Caribbean.
- WMO Media News (2019) Coastal flooding forecast strengthened in Indonesia. https//public.wmo.int/en/media/news/coastal-flooding-forecast-strengthened-Indonesia.
- Zhang, K., D. Gann, M. Ross, Q. Robertson, J. Samiento, S. Santana, J. Rhome and C. Fritz (2019) Accuracy assessment of ASTER, SRTM, ALOS, and TDX DEMs for Hisponiola and implications for mapping vulnerability to coastal flooding. Remote Sensing of the Environment, 225, 290-306. https://doi.org/10.1016/j.rse.2019.02.028.



**Coordination Group for Meteorological Satellites** 

IOC-UNESCO, CGMS-46, 8 June 2018

### Acknowledgements

- For this paper and my participation in CGMS, I represent IOC of UNESCO, which is a member of CGMS.
- The WMO-IOC JCOMM supports IOC to accomplish CGMS Plenary Action 46.12, which invited IOC to provide a paper on guidance to CGMS members on satellite data requirements for the UN Ocean Decade.
- I am deeply grateful to Dr. Jack Kaye, NASA Headquarters, for support to participate in CGMS-47.
- I thank Dr. Albert Fischer, IOC, for the opportunity to represent the IOC at CGMS-47.
- Part of this research was carried out at the Jet Propulsion Laboratory, California Institute of Technology, under a contract with the National Aeronautics and Space
   Coordination Group for Meter Administration.

## CGMS-48 IOC-WP-01 (2020)

- Annual guidance on satellite data requirements for improved coastal ocean prediction and services
  - Contribution to UN Decade of Ocean Science for Sustainable Development
  - Challenges and opportunities of utilizing satellite data to enhance coastal ocean science and services



**Coordination Group for Meteorological Satellites** 

IOC-UNESCO, CGMS-46, 8 June 2018